Part 8 Planning Report

Mayfair Building

July 2016

Original Building



1. View from Parliament Street / Watergate (South west)

Original Building



Existing building



2. View of Service Yard adjoining West façade



4. View from Horse Barrack Lane (South)





6 View from East (City Wall on the right) 7. View of external steps to First Floor


Elevation to Irishtown




Original Proposal



Side Elevation



Original Perspective



Revised Front Elevation July 2016



Proposed Photomontage Facing Watergate Square

Revised Design Concept








Proposed Elevations





Revised Rear Elevation July 2016



non ornire

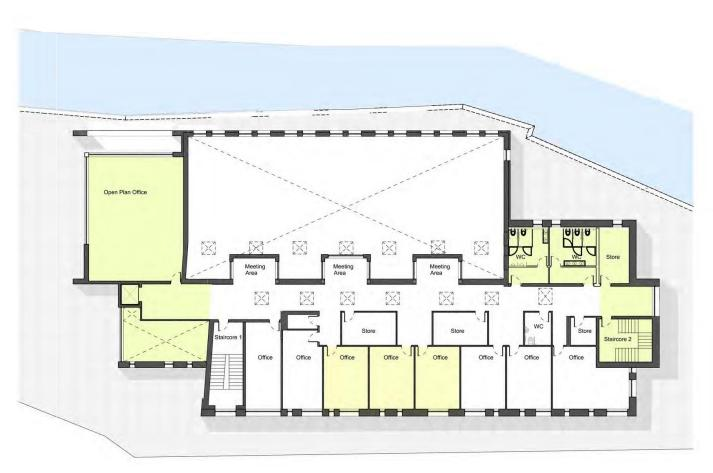


Proposed Photomontage Facing St Francis Abbey and the Brewhouse

Revised Floor Plan July 2016



Revised Floor plan July 2016



Proposed First Floor Plan