BALLYHALE

LOCAL AREA PLAN



KILKENNY COUNTY COUNCIL PLANNING DEPARTMENT 19th July 2004



<u>1</u> <u>INTRODUCTION</u>	1
1.1 LEGAL BASIS	1
1.2 PLANNING CONTEXT	1
1.3 LOCATIONAL CONTEXT	1
1.4 HISTORICAL DEVELOPMENT	2
1.5 URBAN STRUCTURE	$\overline{2}$
1.6 POPULATION	$\overline{2}$
1.7 PLANNING HISTORY	3
1.8 DESIGNATIONS	3
1.8.1 RIVER NORE/RIVER BARROW SPECIAL AREA OF C	
1.8.2 Area of Scientific Interest	3
1.8.3 RECORD OF PROTECTED STRUCTURES	3
1.8.4 INDUSTRIAL ARCHAEOLOGY	4
1.8.5 Archaeology	4
1.9 NATIONAL SPATIAL STRATEGY	4
1.10 PUBLIC CONSULTATION	5
	_
A DOLLGIES AND ODLEGENIES	
2 POLICIES AND OBJECTIVES	6
2.1 HOUSING AND POPULATION	6
2.1.1 DEVELOPMENT STRATEGY	6
2.1.2 URBAN FORM	7
2.1.2.1 Urban form of New Development	8
2.1.3 SERVICED SITES	8
2.1.4 INTEGRATION OF RESIDENTIAL DEVELOPMENTS	8
2.2 Infrastructure	9
2.2.1 SEWERAGE NETWORK	9
2.2.2 SURFACE WATER DRAINAGE	9
2.2.3 WATER SUPPLY	10
2.2.4 FLOODING	11
2.2.5 WASTE	11
2.2.6 TELECOMMUNICATIONS	12
2.3 EMPLOYMENT AND ECONOMY	13
2.3.1 Retail	13
2.3.2 Tourism	14
2.4 EDUCATION AND TRAINING	15
2.4.1 Primary Education	15
2.4.2 SECONDARY EDUCATION	15
2.4.3 THIRD LEVEL EDUCATION	15
2.4.4 ADULT EDUCATION	15
2.5 TRANSPORT	16
2.5.1 ROADS	16
2.5.2 FOOTPATHS AND LIGHTING	16
2.5.3 TRAFFIC CALMING	17
2.5.4 TRAFFIC AT THE SCHOOLS	17
2.5.4.1 Ballyhale National School	17
2.5.4.2 Scoil Aireagail	17
2.5.5 Linkages within the Village	18
2.5.6 PUBLIC TRANSPORT	18
2.5.7 Rail	18
2.6 COMMUNITY FACILITIES DECREATION	10

2.6.1	OPEN SPACE	19
2.6.2 RECREATION		20
2.7	AMENITY ENHANCEMENT	21
2.7.1	CONSERVATION	21
2.7.2	ARCHAEOLOGY	21
2.7.3		22
2.7.4		22
2.7.5	STREETSCAPE	22
	GRAVEYARDS	23
2.7.7		23
2.7.8		23
2.7.9		24
2.8		24
2.8.1		24
2.8.2		25
	HEALTHCARE	25
2.8.4	CHILDCARE	25
<u>3</u> <u>D</u>	DEVELOPMENT OBJECTIVES	27
3.1	Introduction	27
	THE DEVELOPMENT BOUNDARY	27
	LAND USE ZONING	27
	RESIDENTIAL	28
	LOW DENSITY RESIDENTIAL	28
	VILLAGE CENTRE	29
3.3.4		29
3.3.5		29
3.3.6		29
3.3.7		30
3.4		30
3.4.1		30
3.4.2		31
3.4.3		32
3.4.4	EDUCATION AND TRAINING	33
3.4.5	TRANSPORT	33
3.4.6	COMMUNITY FACILITIES – RECREATION	34
3.4.7	AMENITY ENHANCEMENT	35
3.4.8	COMMUNITY SUPPORTS – SOCIAL SERVICES	36
3.5	IMPLEMENTATION	37
<u>4</u> <u>D</u>	DEVELOPMENT CONTROL	38
4.7	•	
	INTRODUCTION Degree Carp and Principles	38
	DESIGN GUIDANCE PRINCIPLES	38
	DESIGN ELEMENTS IN BALLYHALE PLIN DING LINE AND BOUNDARY TREATMENT	38
	BUILDING LINE AND BOUNDARY TREATMENT	38
	HEIGHT AND ROOFS MATTERIALS	39
	MATERIALS	39
	PROPORTIONS NEW PROPERTIAL DEVICE ORMENTS	39 40
4.4 4.4.1	NEW RESIDENTIAL DEVELOPMENT BUILDING LAYOUT AND ORIENTATION	40 41
	DENSITY	41
T. T. ~		+ 2

BIBLIOGRAPHY		70
APPE	NDIX 3 – LIST OF NATIVE TREES AND SHRUBS	66
APPE	NDIX 2 – ECOLOGICAL SURVEY	54
ALLE	ADIA I – I ROTECTED STRUCTURES	
A DDF1	NDIX 1 – PROTECTED STRUCTURES	53
4.8.3	CONSIDERATION OF ALTERNATIVES	51
	Other possible effects	51
4.8.2.4	<i>U</i> ,	51
4.8.2.3		51
4.8.2.2		50
	Human beings	49
4.8.2		49
4.8.1	DESCRIPTION OF THE PROPOSED LOCAL AREA PLAN	49
4.8 T	THE LIKELY SIGNIFICANT EFFECTS ON THE ENVIRONMENT	49
	SHOPFRONTS AND ADVERTISING	49
	PUBLIC UTILITIES	49
4.5	CAR PARKING AND LOADING	47
	ACCESS FOR PEOPLE WITH DISABILITIES	47
	APARTMENTS/DUPLEX STYLE	46
4.4.11		46
4.4.10	ROAD AND ESTATE NAMES	46
4.4.9	SERVICED SITES	46
4.4.8	INTEGRATION OF RESIDENTIAL DEVELOPMENTS	46
4.4.7	PRIVATE OPEN SPACE	45
4.4.6.1	Management plan for Public Open Space	45
4.4.6	PUBLIC OPEN SPACE	44
4.4.5	CAR PARKING	43
4.4.4	ECOLOGY & BIO-DIVERSITY	43
4.4.3	DESIGN	42

1 INTRODUCTION

1.1 Legal Basis

As part of Kilkenny County Council's settlement strategy adopted in the County Development Plan 2002 it is the policy of the Council to carry out an extensive programme of Local Area Plans for settlements throughout County Kilkenny. This Local Area Plan for Ballyhale is part of that policy initiative.

The legal basis for this plan is provided by the Planning and Development Act 2000 (Sections 18 and 19). The Act provides for the preparation of Local Area Plans for any part of the functional area of a planning authority. A Local Area Plan must be consistent with the objectives of the County Development Plan.

It must contain a written statement and maps indicating the objectives of the planning authority for the proper planning and sustainable development of the area to which it applies including detail on community facilities and amenities and on standards of design of developments and structures.

In the text of this proposed plan the plan itself maybe referred to as "the Plan" or "this Plan". In this Plan "the Council" or "the Planning Authority" shall mean Kilkenny County Council.

The Local Area Plan will remain in statute for a period of six years from the date of adoption, notwithstanding any review of the County Development Plan. The Planning Authority may amend or revoke a Local Area Plan at any time. The Local Area Plan will cease to have effect in respect of the Ballyhale area where it is inconsistent with the provisions of the County Development Plan as reviewed. A Local Area Plan must be reviewed at least six years from the making of the previous Local Area Plan.

1.2 Planning Context

It is an objective of the County Development Plan, 2002, (CDP, 2002) Paragraph 7.8.2.1, to prepare Local Area Plans for particular areas, whether rural, urban or suburban as the need arises and as resources permit during the term of the Development Plan. Ballyhale is a designated centre under the CDP, 2002. It will be a policy of the Council to encourage housing development to locate in the designated towns and villages where infrastructural and social services exist or are planned to be provided.

1.3 Locational Context

Ballyhale is located in the south of County Kilkenny, on relatively flat land. The land rises to the south of Ballyhale, to the Kilmacoliver and Carricktriss Hills.

Ballyhale is situated on the N9, the National Primary Route linking Dublin to Waterford city. Ballyhale is approximately 19km south of Kilkenny City. The Dublin-Waterford railway line runs to the west of the village.

1.4 Historical Development

Carrigan¹ states that Ballyhale comes from Baile an Heaghail or Hale's Town, and that this is derived from the Walshs, as Hale was a common Christian name among them. Little is mentioned historically about the village of Ballyhale, but the buildings in the centre date from the late 18th century and may have been a stopping point on the road to Waterford.

1.5 Urban Structure

Ballyhale is a small village, primarily focused on one street, resulting in a linear pattern that extends approximately 500m in length. This linear pattern takes the form of a meandering, sinuous road alignment, which adds interest to the streetscape. There are some smaller roads leading off the Main street, but there is little development on them, and overall a linear pattern predominates.

The plots front onto the street, with agricultural lands to their rear. Plots on the west side of the street tend to be short and consistently narrower than those on the east side, where the plots run deeper and give way to a much greater mix of outbuildings. A tributary of the Little Arrigal River runs along the back of the village to the west of Main street.

Most of the buildings date from the late 18th and 19th centuries, but the exception is the Catholic Church (St. Martin of Tours) which is located on a medieval site, to the rear of houses fronting onto Main street, beside the river. The Church also has a medieval tower (Ballyhale Castle).

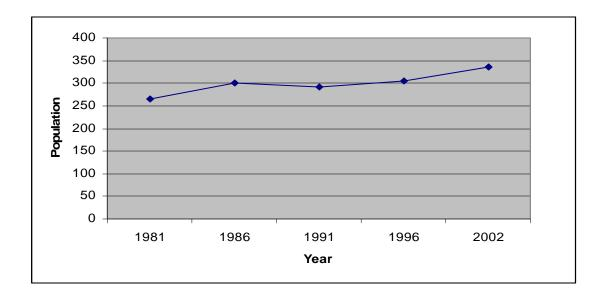
1.6 Population

The village of Ballyhale was not enumerated separately in the Census, but it is situated in the Electoral Division of Ballyhale, which had a population of 335 recorded at the 2002 Census. The recent trends in population are shown in Table 1 below and illustrated in Figure 1.

Table 1: Population in Ballyhale ED between 1981 and 2002

Year	Population
1981	266
1986	300
1991	292
1996	304
2002	335

¹ Carrigan, 1905 The History and Antiquities of the Diocese of Ossory



From the graph, it can be seen that the population has grown relatively steadily from the lowest level of 266 in 1981 to the highest level of 335 in 2002. The percentage growth between 1996 and 2002 was 10.2%, which was greater than the percentage increase for the county as a whole, of 6.7%.

1.7 Planning History

An examination of recent planning history in the town gives some indication of the development trend. Planning permission has been recently granted for a 60 bedroom nursing home and 37 houses.

1.8 Designations

1.8.1 River Nore/River Barrow Special Area of Conservation

The River Nore/River Barrow Special Area of Conservation (site code 002162) is located at the north and to the west of the village at the tributaries of the Little Arrigle River. It includes the stream and floodplain at the northern boundary of the village, see Map 3. A full copy of the site synopsis for this SAC is included in Appendix 2.

1.8.2 Area of Scientific Interest

Ballyhale is situated to the west of Kiltorcan Old Quarries, which is an Area of Scientific Interest, as designated in the County Development Plan, 2002. It is the policy of the Council to "ensure the protection and/or conservation as appropriate of the non-designated sites outlined as areas of scientific interest in the plan and to control development which would be inimical to the preservation or conservation of their essential character".

1.8.3 Record of Protected Structures

Ballyhale has four protected structures recorded in the County Development Plan, 2002, Record of Protected Structures. This includes a medieval tower, a church, a public house and a row of 7 houses. As part of this plan an architectural assessment

of the existing buildings in the village has been carried out, and the Record will be amended in accordance with this assessment under a separate statutory process. The existing Record of Protected Structures is shown in Appendix 1.

1.8.4 Industrial Archaeology

The railway station in Ballyhale (site no. 50:38) is identified as a Grade 4 building of local significance in the Kilkenny County Development Plan, 1992 and in "An Industrial Archaeological Survey of County Kilkenny", Hamond, F. 1990.

Under the National Monuments (Amendment) Act, 1987 the owners of industrial archaeological sites which are deemed important, require planning permission in order to demolish or alter sites.

1.8.5 Archaeology

The Records of Monuments and Places (RPM) of County Kilkenny identifies archaeological sites throughout the county. These recorded monuments are protected under the National Monuments (Amendment) Act 1994. The maps (i.e. the sites and Monuments record for County Kilkenny) showing the archaeological sites throughout County Kilkenny are subject to updating. The RMP is not an exhaustive list of all archaeology in existence. The RMP for County Kilkenny is available for inspection at the Planning Department in County Hall.

Two sites within Ballyhale are identified within the Record of Monuments and Places for County Kilkenny. They are plotted on the Record Maps, and shown on Map 3. The site code KK031-034 is centred around the Church, and the classification includes ecclesiastical remains, the church, graveyard and two fonts. The site code KK031-070 is to the south of the church and refers to a souterrain. Two additional sites (KK032-020 and KK032-043), both ringforts (Rath/Castle), are located to the east of the town.

1.9 National Spatial Strategy

The National Spatial Strategy was published in 2003, and this has set out a strategy for the location of development in the region. This has identified Kilkenny City as a hub, and Waterford City as a gateway².

The Strategy also makes reference to the network of villages that has developed throughout the south east region, with the support of a traditionally prosperous agricultural base. In the context of falling farm-based employment the Strategy states that there is a need to address the development of these villages, and to enhance the attractiveness of them as residential areas and locations for other functions, such as tourism, drawn to the region by the Waterford gateway and the extensive network of larger urban centres throughout the region. Such initiatives could include local infrastructure servicing programmes either by local authorities or in partnership with the private sector, the acquisition of key sites that unlock potential for back-land

-

² Gateway – a nationally significant centre, whose location and scale supports the achievement of the type of critical mass necessary to sustain strong levels of job growth Hub – a town that links the capability of the gateways to other areas

development and complementary policies to encourage people to live in villages by making them more pleasant places to live.

1.10 Public Consultation

The Planning and Development Act 2000 introduced statutory Local Area Plans and a requirement that planning authorities take whatever steps they considered necessary to consult the public in preparing a Local Area Plan.

The first step undertaken in the public consultation process was the preparation of an information leaflet, which notified the public of the date and time of a consultation meeting. This leaflet also contained an explanation of the Local Area Plan process and some background information. Leaflets were distributed to local retail outlets and posted to representatives of local community groups and organisations which had been identified through the County Development Board. Statutory bodies and Government agencies were also notified and sent a leaflet. In addition, the meeting was advertised on the Council website, on local radio and in the local press.

A public consultation meeting was held on the 9th April 2002 in Scoil Aireagail, Ballyhale which was very well attended. This meeting was held in order to obtain local knowledge to assist in compiling a profile of the area, and to learn the views of the participants, which would be an input into the preparation of the Local Area plans. The entire group was divided into six smaller groups, to discuss a number of topics with the aid of a facilitator. Each group dealt with four headings from the following list:

Housing and Population
Infrastructure
Employment and Economy
Education and Training
Transport
Community Facilities – Recreation
Amenity Enhancement
Community Supports – Social Services

Much useful, detailed information was provided at the meeting, which was used to compile a profile of the area, and the views and recommendations raised by the participants in relation to each topic were recorded. These points have been considered in full, and have contributed to the drafting of the objectives and policies within this proposed Local Area Plan.

Following this meeting, a leaflet was drawn up outlining the issues raised and the next steps in the Local Area Plan process. This was circulated to the attendants of the meeting, and copies were also made available in local retail outlets.

Each of the headings is discussed in the next section, with the results of the public consultation being used to devise policies and objectives for Ballyhale.

2 POLICIES AND OBJECTIVES

A total of eight headings were discussed at the public consultation meeting. Each heading is dealt with below, in a structured format. First, the issues raised by the participants at the public consultation are outlined. Second, the existing situation, based on survey, research work and local information gathered, is discussed. These are then used to formulate policies and objectives under each heading.

2.1 Housing and Population

At the public consultation, there was general agreement about the need to increase the population to support the schools and services. It was noted that there was a large employment base in Ballyhale and it was considered that there were insufficient residential units to serve this large employment base.

With regard to house design, some specific suggestions were for a better housing mix and for a high proportion of open space, in low density housing, suitable to the village setting. The new development known as Hazelbrook was cited as a pleasant example of a housing scheme.

2.1.1 Development Strategy

Ballyhale had a population of 335 recorded at the 2002 Census. The capacity of Ballyhale to accommodate population growth can be examined by assessing the capacity of the services available, such as infrastructural, community and educational services.

With regard to the infrastructural services, at present there is no spare capacity available in either the water supply or sewerage networks. Flooding has occurred in Ballyhale in the past, and development must avoid areas that are subject to flooding.

Ballyhale has well developed community and educational services and a large demand for housing.

The development strategy for Ballyhale will provide for the consolidation of the existing built-up area and infill development, proportionate to the existing village, which will be socially cohesive and will support appropriate service expansion. The Council will encourage the planned housing development of serviced lands within the development boundary. Development on any zoned land must be at sustainable densities.

Policy:	To ensure the controlled development of Ballyhale which
	reflects the character of the existing village in terms of
	structure, pattern, scale, design and materials with adequate
	provision of open space

Objectives: 1. To protect the residential amenity of existing dwellings

- 2. To ensure a high standard in design, layout, provision of open space, landscaping and variation in house type and size in new residential developments
- 3. To have a good social mix in new residential developments providing a range of unit types/sizes
- 4. To control development of one off houses on the fringes of the Ballyhale development area in order to maintain a clear line between the built up area and the rural countryside.
- 5. To encourage the provision of landscaped pedestrian and bicycle links between and within residential areas and the village centre
- 6. To implement the Housing Strategy contained in appendix A of the County Development Plan 2002
- 7. To ensure that an adequate amount of land is included in the development boundary of the village to cater for its expansion over the period of the plan
- 8. To encourage planned housing development of serviced lands within the development boundary. The Planning Authority will require that serviced/serviceable lands will be developed in depth and at sustainable densities. The use of degraded or brown field sites will be preferred and utilised where possible in order to improve the environmental character of the village

2.1.2 Urban Form

The need for any new development to reflect and respect the existing scale and character of Ballyhale, and not to impinge on existing residential amenity, was a view expressed at the public consultation.

As described in Section 1.5, Ballyhale has a linear pattern, mainly focused on one street, the N9. The sinuous and meandering nature of this street adds great interest to the streetscape in Ballyhale. The relatively few bungalows and ribbon development on the edges also gives compactness to the village. Furthermore the continuity of the building line and the relatively few infill sites along the street also enhance the streetscape composition and the sense of enclosure.

The deeper plots on the east side of the street give way to a series of small agricultural courtyards. The arrangement of these can be attractive, and possibly provides a template for their future redevelopment, particularly where the outbuildings could be rehabilitated and re-used.

The general composition and form of buildings is consistent with other towns and villages in the area. Most buildings through the centre of the village are two storey in height (although the actual heights can vary considerably within this range), with the number of bays ranging from 2 to 5. Roofs mainly present a traditional pitch of slate. All buildings in the village are rendered (the notable exception being the Church tower and one of the public houses which has been stripped of its plaster/dashing) and most of these have a painted finish. Most of the buildings have a simple, traditional finish and do not tend to be decorated or detailed to any great degree, though a few of the buildings present decorative quoins and pseudo mouldings over windows, and at least one has polychromatic brick work on chimneys. Red brick is commonly used in chimneys and a few buildings have red ridge tiles.

2.1.2.1 Urban form of New Development

When designing for new infill development, consideration should be given to the existing building fabric, for it is the existing pattern and appearance of these buildings, related to the unique history and morphology of a place that makes one village or town different from the next. The building fabric therefore is a reflection of the character of a place and this character should not be eroded, either through dereliction, decay and/or demolition and replacement with insensitive new build, for then the uniqueness of the place is eroded.

Where possible, consideration should always be given to building conservation. Where conservation is not possible, as in cases where there is already a gap in the streetscape, or where a conservation architect or other specialist in the area considers a building as structurally unsound or prohibitively expensive to merit conservation, then consideration will need to be given to designing a new building. Guidance on this is given in Appendix 1: Urban Design Guidelines on Future Development.

The aim for greenfield sites on the edge of the existing built up area should be for the extension of spaces which are in harmony with the village character, and schemes should mainly be urban in form as opposed to suburban.

Objectives:

- 9. To ensure that infill development is contextually compatible as is outlined in Appendix 4
- 10. To redevelop derelict sites for social and affordable housing as the opportunity arises
- 11. To ensure the maintenance and preservation of housing within the village centre, and to encourage continued residential use of upper floors. To encourage the building of new infill development where vacant plots exist
- 12. To encourage sensitive conversion to residential or tourist accommodation use of historic structures, including old industrial buildings, whose original use has become redundant

2.1.3 Serviced sites

It will be an objective of this Plan to provide for serviced sites in Ballyhale which can allow people to design their own homes on their own sites. This would have the potential to alleviate pressure for ribbon development and urban generated rural housing on the approaches into Ballyhale. Maximum recommended densities for this zoning would be in the range of 2 to 5 per acre, depending on the quality of design. Design guidance on this is available in Chapter 4 and in Appendix 4.

Objective:	To zone an area of land for the sale of serviced sites for the
	development of large, detached, low density dwellings

2.1.4 Integration of Residential Developments

In assessing any new development in Ballyhale, the Council may have regard to the development potential of adjoining land, and will assess any application with a view to providing for the development of these lands in an integrated manner. This applies to any land parcel, and relates to all aspects of development, including open space provision, access arrangements and pedestrian and cycle links.

The distinction between any residential schemes should be maintained by the use of design and detailing, to give each its own distinct identity.

Objective:	To assess any new development having regard to the development potential of adjoining land
Objective:	To ensure the integration of adjoining residential schemes, where appropriate, in relation to pedestrian and cycleway links, public open space provision and scheme layout

2.2 Infrastructure

For development to proceed within the village, it will be necessary for development proposals to address the effects imposed on existing water services (water supply, foul drainage and storm drainage systems).

The Council will seek to secure the upgrading of the existing water services through agreements with developers and/or landowners as appropriate.

Objective:	To secure the upgrading of all water services through
	agreements with developers and/or landowners as appropriate

2.2.1 Sewerage Network

Ballyhale is served by a sewerage scheme with secondary treatment, which is currently operating over its design capacity. During the public consultation the need to increase capacity to cater for future development was discussed.

The sewage treatment plant is modular, and is capable of extension as required.

Policy:	To ensure that the necessary sewerage facilities to serve the
	needs of all development within the village and to prevent
	pollution are provided

Objective:	To maintain and improve sewerage services
Objective:	To prohibit the connection to the sewerage system of any proposed development out of phase with the overall development of the village or where the existing services are committed for other development
Objective:	To preserve free from development the way leaves of all public sewers

2.2.2 Surface Water Drainage

It is an objective of the Council to secure the disposal of surface water associated with developments to avoid increase in the risk of flooding. This objective is to be

achieved in keeping with modern good practice and having regard to the characteristics and attributes of each site.

Policy:	To seek positive surface water drainage incorporating discharge flow
	attenuation for all green field site developments other than those that
	are isolated and small in scale and unlikely to increase the risk of
	flooding

This means that all storm water shall be collected in a storm water pipe network with attenuation and disposed of to a watercourse, and shall not be directed to a soakpit. It will be the responsibility of the developer to prove that the pipe network and/or watercourse into which discharge is proposed has an adequate capacity, and will not give rise to flooding off site.

Ground soakage for roof water from houses may be permitted subject to the developer establishing that site is suitable.

The onus is on the developer to establish that the receiving drainage system and/or watercourse can cater for the discharge without increased risk of flooding off site.

It is important that any development that takes place within the area defined as the SAC does not adversely impact on the SAC which includes water quality. Therefore the nature and extent of development considered within the SAC lands will be determined by its likely environmental impact. The Council will consult with the Heritage Service of the DOEHLG and other relevant bodies with regard to any proposed development within the boundaries of the SAC designation.

2.2.3 Water supply

At the public consultation concerns were expressed with the existing water supply, with issues relating to the quality, the levels of aluminium, limescale and the taste of the water.

Ballyhale is served by the Bennettsbridge Water Supply Scheme. At present, water supply volumes in the scheme are inadequate to meet any further development, and any new developments will be required to provide a temporary private water supply, which will be maintained indefinitely until the public water supply is upgraded.

Aluminium is not used in the treatment process and there has never been any excess aluminium detected in the supply.

Although the issue of water quality was raised at the public consultation, Water Quality Analyses over the years show that water quality in the area is high. However, as outlined in the County Development Plan, 2002, there is a policy of continuous monitoring by the Council of all water sources to ensure that water quality remains high. Limescale (caused by hardness) is not a health issue and for this reason funding for treating water for hardness is not generally made available.

Policy:	To provide water in sufficient quantity and quality to serve the needs of the existing and future population, and future commercial development
Objective:	To provide sufficient water to serve all lands zoned for development in this plan
Objective:	To continuously monitor water quality in the area to ensure the maintenance of high water quality standards
Objective:	To preserve free from development the way leaves of all public water mains

2.2.4 Flooding

Flooding was a critical issue, as identified at the public consultation. According to local sources, flooding of the Ballyhale stream has occurred a few times in the last ten years, and has caused flooding on the Station/Kiltorcan road, at the Church and to the rear of buildings on the east of Main street. The development strategy for the village should be to avoid areas for development which may be subject to flooding.

Policy/ Objective:	To obtain the necessary funding for the completion of an expert
	study into the ongoing flooding problems being experienced in
	Ballyhale and the remedial defence works required to prevent
	its reoccurrence in the future

2.2.5 Waste

Issues raised at the public consultation included an expression of support for the extension of recycling facilities, and for kerbside facilities. The existing monopoly with only one waste collector serving the area was criticised, and the high cost of waste collection was blamed for an increase in dumping.

Kilkenny County Council has adopted the South East Regional Authority Waste Management Strategy, and the policy for Kilkenny is set out in the Waste Management Plan for the period 2000-2004.

Waste collection was privatised by the Council in the 1990's and waste is now collected in Ballyhale by private contractors. European Union environmental policy dictates that the 'Polluter pays principle' be applied, which means that the full costs associated with environmentally sound recovery and disposal of waste are charged to the customer.

With regard to recycling, it is Council and regional policy that bottle banks for clear, green and brown glass and aluminium cans are provided at villages throughout the county. There is a bottle bank in Knocktopher at present, located to the south of the Church, on the side of the road, where glass bottles and drinks cans can be recycled. It is an objective of the Council to relocate these bottle banks to a more suitable location, with the agreement of the local community.

The aim is to have one bottle bank per 1000 head of population by the end of 2005. Kerbside collections for recyclables was introduced in late 2003. These collections cover newspapers, cardboard, magazines, food cans, drink cans and plastic. Glass is still disposed of at the Bottle banks.

The South East Regional Waste Management Plan has an objective to provide a civic amenity site for a full range of household recyclables including hazardous and non-hazardous waste. This will be located in Dunmore, at the existing landfill facility.

The importance of education and awareness in the encouragement of recycling and promoting more sustainable practices is acknowledged by Kilkenny County Council, and endorsed by the appointment of an Environmental Awareness Officer in 2002. This Officer provides regular dissemination of information through group meetings, leaflets and other promotional materials, and any community can access these services. These services will continue to improve the level of environmental awareness throughout the county.

Policy:	To continue to encourage and facilitate recycling and the
	minimisation of waste in line with the South East Regional
	Waste Management Plan objectives

Objective:	To ensure Ballyhale has an adequate solid waste collection system
Objective:	To relocate the recycling bins at Knocktopher to a more appropriate location, with the agreement of the local community
Objective:	To continue to work with and encourage the prevention, minimisation, re-use, recycling and safe disposal of waste in line with the South East Regional Waste Management Plan

2.2.6 Telecommunications

Telecommunications have become centrally important to the prospects of any local economy, and their role in the development of Ballyhale is acknowledged. There is an ESAT Digifone telecommunications mast located in Ballyhale Garda Station, but problems were identified at the public consultation with some mobile network coverage. A broadband line has recently been installed between Gowran and Mullinavat.

Policy:	To ensure that the necessary telecommunications and electricity
	supply are available for the existing and future development of
	Ballyhale

2.3 Employment and Economy

At the public consultation, the strong employment base and the advantages of Ballyhale as a location for employment were noted. These include its location on the N9, and proximity to both Waterford and Kilkenny.

At present, the largest employers in Ballyhale are Kilkenny Mantlepieces (approx. 36 employees), LCD Engineering Ltd. (9) and Surelight Engineering Ltd. (6).

Thus the employment sources in the village are mainly in the secondary sector, and there is very little service sector in the village. Any sustainable land-use policy must provide for a balance between the provision of housing and the provision of employment opportunities. If the provision of residentially zoned land exceeds the potential for employment opportunities, this will result in a high level of commuting, which is unsustainable. The creation of employment opportunities should be matched to the growth of the village.

The Council will ensure that sufficient land is zoned to allow for the provision of a suitable employment mix. The zoning of the village centre will include provision for a mix of employment sources and additionally a site specific for the development of industry will be designated.

Objective:	To encourage job/employment creation initiatives on appropriately zoned and serviced land
Objective:	To facilitate, or assist in identifying agencies which can facilitate, community-led job creation schemes
Objective:	To have all new industrial developments appropriately landscaped and screened

2.3.1 Retail

Ballyhale's commercial services are spread along the length of Main Street, and include Holdens and the Post Office in addition to public houses.

The Retail Planning Guidelines for Planning Authorities sets out Government policy in relation to shops in small towns and rural areas³. The vital role that foodstores and supermarkets play in maintaining the quality and range of shopping in smaller rural town centres and assisting in the anchoring of the surrounding local economy is recognised. Planning policies should be supportive of local facilities in small towns and villages which provide an effective and valuable service to the local economy.

The facilitation of additional commercial activities to serve future development will be done through appropriate zoning in accordance with the CDP 2002 and the Retail Planning Guidelines, 2000. There will be a clear presumption in favour of centre locations for new developments, i.e. in the village centre zone.

³ Department of the Environment and Local Government, 2000 Retail Planning Guidelines for Planning Authorities

Where it is not possible to provide the form and scale of development that is required on a site within the town centre, then consideration can be given to a site on the edge of the town centre. An edge of centre location is one within easy and convenient walking distance from the town centre, and providing parking facilities that serve the centre as well as the new development, thus enabling one trip to serve several purposes.

Out of centre retail developments will not be allowed if their provision is likely to lead to a reduction in the range of local facilities in towns and villages or affect the diversity of shops or lead to the loss of general food retailing from the centre of smaller towns. Out of centre locations are clearly separate from a town centre but within the urban area, including programmed extensions to the urban area.

Policy:	To facilitate the expansion of the retail base to serve the needs of the current and future population, in accordance with the policies as laid out by the County Development Plan 2002 and the Retail Planning Guidelines, 2000
Objective:	To encourage the upgrading and expansion of existing retail outlets and the development of new outlets in the village centre to serve local need

2.3.2 Tourism

The many attractions of Ballyhale for tourism development were discussed at the public consultation. These include the golf course, go-karting, its proximity to Mount Juliet and the availability of accommodation such as B & B's and self-catering. It was felt that more could be done to exploit this tourist potential. Some suggestions included the development of walkways in the village, along historical mass-path routes.

In relation to tourism, the National Spatial Strategy has made reference to the capacity of the areas of the south east to augment their established agricultural strength through specialist tourist attractions, based on the region's attractive coastline, river valleys and uplands.

The development of walkways is discussed further under Section 2.6 Community Facilities – Recreation.

17:11	
Kilkenny C	ity and County Tourism, SERTA, Fáilte Ireland, The
local Develo	opment Association, Barrow Nore Suir Development
Company, le	ocal community groups and business interests

Objective:	To facilitate and encourage the development of facilities catering
	for tourists in Ballyhale

2.4 Education and Training

At the public consultation, the main problem identified related to the lack of physical capacity at the Vocational School and the operation of the schools bus service. In general, there was satisfaction expressed with most of the educational facilities.

2.4.1 Primary Education

Ballyhale National School, or Scoil Phádraig, is the primary school serving both Ballyhale and Knocktopher. At present, the school has 130 pupils, and 6 classrooms, five of which are in use. With its present facilities, the school has capacity for approximately 180 pupils. The school has a grass playing field to the rear, and a hard surfaced area to the side. There is a daily school bus service serving Knocktopher.

The Pre-School also operates from a spare classroom in the National School.

2.4.2 Secondary Education

At secondary level, there is a Vocational School (Scoil Aireagail) located on the south side of Knocktopher, which serves Ballyhale. At present the school has approximately 327 pupils, with 18 permanent classrooms. Enrolments in the school have been increasing in recent years, and this year 2 prefab classrooms are being used. This school has grass playing pitches located to the north, adjoining the church and graveyard, which are leased from the parish. It also has hard surfaced multi-purpose courts for basketball/volleyball and tennis located to the side of the school, which are leased from a landowner.

One of the problems identified at the public consultation was the operation of the schools bus service. The bus service collects both primary and secondary school children, and this results in very early collection times for the secondary pupils.

Objective:	To co-operate with the Department of Education in the provision of an adequate number of school places to serve the needs of the village's population
Objective:	To support the provision of an appropriate level of service for school transport

2.4.3 Third level Education

A Post Leaving Certificate courses is offered in Scoil Aireagail, for hairdressing. The nearest third level facility is located in Waterford, the Waterford Institute of Technology, which offers a wide range of courses.

2.4.4 Adult Education

Some evening classes are offered in Scoil Aireagail, but the consultees felt that there was not a wide enough range available. A need was also identified for literacy classes. Concern was expressed with proposed cutbacks to the FAS Community Employment scheme.

Scoil Aireagail offers evening classes in computers, woodwork, French and cookery. It also provides Computer classes during the day.

The FAS Community Employment Scheme operating in the area at present, the Newmarket scheme, provides employment for 15 people and has undertaken work with Newmarket Tidy Towns, and maintenance work in Ballyhale.

Objective:	To facilitate the development of educational opportunities and facilities to meet the needs of the existing and future population
Objective:	To support the continuation of the FÁS Community Employment Scheme or other equivalent/replacement scheme

2.5 Transport

2.5.1 Roads

The main road running through Ballyhale is the N9, the National Primary Route linking Dublin to Waterford city. There are three other local roads; the Station road, the Knockwilliam road and the Ballybray/Coolmore road.

2.5.2 Footpaths and Lighting

The priority areas for footpaths identified at the public consultation were the improvement and widening of the footpaths along Main street, and the extension of the footpath out to the Vocational School, in Knocktopher.

The footpaths in Ballyhale are of varying quality in terms of width and condition. Any new developments in the area should be levied to improve both footpaths and public lighting throughout the village.

Considering the inter-dependency between Ballyhale and Knocktopher, it is appropriate that a pedestrian and cycle linkage should be provided to link the two settlements. To develop a footpath along the N9 would involve land acquisition, public lighting, drainage and road widening. To accomplish this a significant amount of funding would be required and this would require approval from the NRA. It is unlikely that this will come to fruition until after completion of the N9 Kilcullen to Waterford Scheme.

Policy:	To provide quality lighting and footpaths throughout the village that will secure the safe movement of pedestrians, cyclists and drivers alike
Objective:	To require appropriate public lighting as part of any new residential development
Objective:	To improve the provision of footpaths leading from the village centre to Scoil Phádraig

Objective:	To examine the provision of a safe pedestrian and cycleway
	linkage between Ballyhale and Knocktopher

2.5.3 Traffic calming

At the public consultation there were a number of issues in regard to traffic calming. These included concerns about the high volume and speed of traffic passing through the village, and the need for a pedestrian crossing on Main street. A traffic calming scheme for Ballyhale is due to be designed in the near future, and implementation will depend on National Roads Authority funding. This traffic calming scheme will be advertised under the procedures set out in the Planning and Development Act 2002, and the accompanying regulations.

In relation to speeding and speed limits, Kilkenny County Council carry out a general review of speed limits every two to three years and Ballyhale's speed limits will be reviewed during the period of the Plan.

Policy:	To provide a safe management system in the village that will secure the safe movement of pedestrians, cyclists and drivers alike
Objective:	To investigate how a safe pedestrian crossing facility can be provided on the Main road in the village having regard to the need criteria and financing
Objective:	To review the speed limits in Ballyhale during the period of this Plan
Objective:	To design and implement a traffic calming scheme in Ballyhale in conjunction with the National Roads Authority

2.5.4 Traffic at the Schools

2.5.4.1 Ballyhale National School

One of the main safety concerns raised related to traffic at the primary school, where there is a need for a designated pick-up/drop-off area. There was also a need identified for a pedestrian crossing on Main street.

Staff parking at the school is provided within the curtilage, and there is a designated area for buses. However, there is no pick-up/ drop-off area, and this should be provided in the interests of safety. With regard to signage at the school, there are hazard lights and signage to alert drivers to the location of the school.

2.5.4.2 Scoil Aireagail

Parking for the staff is provided within the curtilage of Scoil Aireagail. There is a designated bus parking area also, and buses drive into the school to pick up/drop off. There is no pick up/drop off area for parents, but the road is quite wide at this point,

and it does not pose a significant traffic hazard. There is signage in place indicating the location of the school.

Policy:	To provide a safe traffic system at Ballyhale National School that will prioritise and secure the safe movement of children
Objective:	To implement a safe car-parking system at both Ballyhale National School and Scoil Aireagail

2.5.5 Linkages within the Village

As discussed in Section 2.1.4, in assessing any new development in Ballyhale, the Council may have regard to the development potential of adjoining land. One of the elements of this integration will be the provision of pedestrian and cycle linkages between all new developments, to provide for a pleasant network of routes and walkways interlinking the village. There is an existing pedestrian link between the centre, to the rear of the Parochial house and Kiltorcan, and this historical link is an amenity feature in the village.

Objective:	To provide for appropriate pedestrian and cycleway linkages between all new and existing developments
Objective:	A pedestrian/cycle linkage shall be provided to link the open space area to the west of Main street and rear of the church through the land to the northwest back out to Main street as indicated on the zoning objective map

2.5.6 Public transport

At the public consultation it was discussed that there was a requirement for a bus shelter at the bus stop, which is located to the north of the Post Office.

Ballyhale is well served by public transport, located as it is on the main route between Waterford and Dublin. There is a frequent Expressway service running on this route, Route 4. In addition, there are two other routes serving Ballyhale – Route 73 which runs between Waterford and Athlone and on to Longford, and Route 365 which is a local route serving Waterford to Thomastown twice on a Thursday.

Objective:	To co-operate with bus operators to improve the safety and
	comfort of the existing bus stop

2.5.7 Rail

The Dublin-Waterford railway line runs to the east of the village. In the past there was a train station in Ballyhale, to the west of the village, in Kiltorcan but there is no station there at present. The nearest station is in Thomastown.

2.6 Community Facilities – Recreation

2.6.1 Open space

At the public consultation meeting, the deficiency in open space in Ballyhale was highlighted. In addition, the potential of the Ballyhale stream for amenity purposes was noted.

There is one area of open space in Ballyhale at present, known as the Paddock, located in front of the Parochial House. Planning permission has recently been granted on this site for 10 houses.

Ballyhale needs a green/open space or village park as a focal point for social and community events. The stream that runs to the rear of the buildings on the west side of Main street is an attractive feature which should be included in any future open space strategy for the village. There are areas of vacant land here at present, and a small linear park shall be developed along the stream in this area linking from the N9 opposite the school through to an area to the rear of the Church.

It is important for the quality of this open space that it be developed as a meaningful route through the village and this requires the provision of an access point through the residentially zoned land to the north and out to the main street. The provision of this linkage through to Main street shall be subject to negotiation with the relevant landowners.

This open space should be designed in accordance with best practice. This area will form a large open space in Ballyhale and will require an Amenity Scheme for its proper development. Further details on this are given in Chapter 4.

An area of open space shall also be provided to the north of the village, on either side of the stream's edge, to the east of the Main street, to reflect the designation of this area as an SAC.

The carrying out of amenity or maintenance works could have an adverse impact on the quality of the SAC, and therefore prior to any works being carried out it is advisable to consult with the Wildlife service.

Policy:

- 1.The Planning Authority will not normally permit development which would result in the loss of public or private playing fields, parks, children's play space, amenity open space or land zoned for recreational or open space purposes. An exception may be considered where all of the following requirements are demonstrably met:
- a) There is a clear excess of playing fields or open space provision within the area. This should take into account the long-term needs of the community, the type and recreational and amenity value and accessibility of such provision.
- b) Alternative compensatory provision is made which is both accessible to and of equal or greater quality and benefit to the community.

- c) The continued use, proper maintenance and enhancement of the amenity/facility can best be achieved by the redevelopment of a small part of the site that will not adversely affect its overall sporting, recreational and/or amenity value of the facility.
- d) The site is indicated for an alternative use in the development plan.
- 2. It is the policy of the Council to provide, maintain and manage a children's play area in Ballyhale within public open spaces or other suitable locations where it is appropriate and as finance and resources permit.
- 3. The Council will investigate ways of improving the quality and capacity of existing sporting and recreational facilities.
- 4. The Council will investigate ways of assisting in the provision of new sporting recreational and leisure facilities through initiatives in both the public and private sector.

Objective:	To provide quality open space to meet the needs of the existing and future population
Objective:	To ensure that all residential developments address adjoining open space to provide for their passive supervision
Objective:	To enhance and protect the quality of the stream, whilst maximising its amenity potential
Objective:	To protect the banks of the stream and develop a river walk along it, in conjunction with the relevant statutory bodies and voluntary groups
Objective:	To prepare an Amenity scheme for the Park during the period of this plan
Objective:	A pedestrian/cycle linkage shall be provided to link the open space area to the west of Main street and rear of the church through the land to the northwest back out to Main street as indicated on the zoning objective map

2.6.2 Recreation

At the public consultation it was noted that Ballyhale is well served by recreational facilities generally, but the Community Centre is in need of an upgrade. The GAA – Ballyhale Shamrocks – pitch (Pairc an Seamróg) is located to the north west of the village centre. There is a Soccer club – South End United - which utilises the sports fields at the Carmelite friary in Knocktopher.

The community centre provides a venue for local clubs and organisations to meet, and is well used. Some of the local organisations who utilise this facility include the Women's Guild and Gymnastics. The upgrading and continued use and expansion of uses should be encouraged in the centre.

The playing field at the National School is used occasionally by both Foróige and the GAA Under-8's team. Scoil Aireagail is used by Macra na Feirme and the IFA for evening classes.

Objective:	To ensure	the	maximisation	of	the	Community	Centre	as	a
	facility for t	he (community						

2.7 Amenity Enhancement

The main issues to emerge at the public consultation with regard to Amenity enhancement related to the stream and to litter.

Policy:	To provide an aesthetically pleasing appearance for both the
	built and natural environment of the village

2.7.1 Conservation

There are many features worthy of preservation and protection in Ballyhale. The Record of Protected Structures is set out in Appendix 1.

It is an objective of the Council to preserve Protected Structures. Alterations to Protected Structures normally require planning permission and should be subject to early consultation with Kilkenny County Council's Conservation Officer and/or the National Monuments and Architectural Protection Division of the Department of the Environment, Heritage and Local Government. Generally, all repair and maintenance works should be carried out on a 'like for like' basis and in accordance with the Conservation Guidelines published by the Department of Environment & Local Government, 1996. In addition, the Council will assess any application for redevelopment or infill for its contribution to the streetscape.

In general, new development should relate closely to the established character of the village, respecting the disciplines of established building form, massing, height, alignment, orientation and window proportions. Further details on this are set out in Chapter 4 and Appendix 4.

Objective:	To seek the conservation and protection of the buildings listed
	in the Record of Protected Structures

2.7.2 Archaeology

It is Council policy, in considering development proposals which would affect the sites as outlined in Chapter 1, to have regard to the recommendations of the Department of the Environment, Heritage and Local Government concerning archaeological assessment and the monitoring of excavations during construction.

Objective:	To have regard to the recommendations of the Department of
	the Environment, Heritage and Local Government, concerning
	archaeological assessment and the monitoring of excavations
	during construction, in considering development proposals
	which would affect any archaeologically designated sites

2.7.3 Dereliction

The majority of the buildings in Ballyhale are in good condition, with only a few examples of dereliction or vacant sites, including the site adjacent to the hall and the site to the south of the town. Guidelines for the redevelopment of sites are outlined in Chapter 4 and Appendix 4.

Policy:	To encourage and provide for the sensitive redevelopment of derelict sites in the village
Policy:	To implement the Derelict Sites Act 1990 in order to ensure the removal of dereliction within the Plan period as resources permit

2.7.4 Litter

Litter was identified as an issue. At present employees from the Fás Community Employment Scheme clean the street. This was discussed under Section 2.4.4 Adult Education.

Some of the litter bins in the village are in need of replacement. Kilkenny County Council recently published its Draft Litter Management Plan, 2003 – 2006, which includes an objective to provide additional and improved litter bins in strategic locations and to maintain, or make arrangements for, the maintenance of existing bins.

Objective:	To improve the quality of bins in the village through
	maintenance and/or replacement
Objective:	To implement the provisions of the Litter Management Plan

2.7.5 Streetscape

In general the Main street through the village is reasonably wide, allowing cars on the east side to be parked perpendicular to the road. A redesign of the street, with new kerbing, stone setts and/or alternative paving materials could give greater definition to the streetscape, including designated spaces for car parking, tree planting, seating and footpaths.

There is a traditional water pump located on the east side of Main street, and this is a feature of historical interest in the street, and should be retained.

The billboards on the approach into the village from the Waterford side detract from the view of the historic Church, and should be removed.

Objective:	To examine the feasibility of enhancing the streetscape in the centre of the village by narrowing the main carriageway, extending the footpath and incorporating designated car parking bays and trees, defined by attractive kerbing and surface materials
Objective:	To maintain the traditional water pump as a historic feature of interest in the streetscape
Objective:	To seek the undergrounding of all utility cables in the village centre
Objective:	To preserve the character of the village, with control of shopfronts and advertising
Objective:	To seek the removal of the billboards, which block the view of the Church, on the Waterford approach into the village

2.7.6 Graveyards

A graveyard, identified in the Sites and Monuments Record (KK031-03402), is located adjacent to St. Martin's Catholic Church.

Before work is undertaken in a graveyard, ownership and legal status should be checked carefully. A licence is required from the Heritage Service of the Department of the Environment, Heritage and Local Government prior to undertaking any work on any graveyard that is a Recorded Monument. A useful publication is "The Care and Conservation of Graveyards" produced by the Office of Public Works.

2.7.7 The Stream

The stream that runs through Ballyhale, to the back of the Church and graveyard is an attractive feature. The section of the stream that runs to the north of the village is designated as a Special Area of Conservation (SAC site code 002162). There are opportunities to enhance the interface between the stream and development fronting onto Main street, similar to that created in the Hazelbrook development. This will assist in benefiting local wildlife.

Objective:	To adopt a uniform and consistent approach for the integration					
	of the stream into future developments fronting onto Main					
	street					

2.7.8 Planting

Appropriate planting can be used to enhance the environment and additional planting would add to the amenity of the village, and would also add to any new developments. Landscaping requirements for new developments are outlined in Chapter 4.

Objective:	To require appropriate planting of semi-mature trees, using native species where possible, in any new development and to preserve and augment existing mature trees and hedgerows
Objective:	To retain the trees as identified in the zoning objectives map except where their removal is due to the interests of public safety and good design or the trees are in an unhealthy state
Objective:	To encourage the appropriate planting of semi-mature trees along Main street

2.7.9 Ecology

An Ecological Survey of the Ballyhale area was carried out by an Ecologist as part of this plan process. This report is included as Appendix 2. One area of interest has been identified in Ballyhale, around the stream. This is of ecological interest for its good quality habitats and associated fauna. Being undrained it also flows at or near field level which is unusual and attractive in itself. The frequent plants are water dropwort *Oenanthe crocata*, brooklime *Veronica beccabunga*, watercress *Nasturtium officinale* and water crowfoot *Ranunculus penicillatus* and there are grey wagtails and kingfishers also.

The juxtaposition of tall lime and other trees, the stream and Ballyhale Castle, now a bell tower for the church, also forms a good bat habitat. This area has been zoned for open space purposes, and its protection is an objective of this plan.

It is important that any development that takes place within the area defined as the SAC does not adversely impact on the SAC which includes water quality. Therefore the nature and extent of development considered within the SAC lands will be determined by its likely environmental impact. The Council will consult with the Heritage Service of the DOEHLG and other relevant bodies with regard to any proposed development within the boundaries of the SAC designation.

Objective:	To ensure the protection and/or conservation as appropriate of
	both the designated and non designated sites outlined as areas
	of ecological interest in the plan and to control development
	which would be inimical to the preservation or conservation of
	their essential character

2.8 Community Supports – Social Services

2.8.1 Services

At the public consultation, the main commercial service deficits identified were a bank, butchers, hairdressers and pharmacy. In relation to social services, the main deficits identified were a day care centre for the elderly, a nursing home and a crèche.

Ballyhale and Knocktopher are relatively well served by commercial services in proportion to their size. Ballyhale's service base should expand to keep pace with development and to maintain its role in the local rural area.

Objective:	To maintain the role of Ballyhale as a local market centre for its
	rural catchment area and to enhance its role as a centre to
	service its anticipated expansion during the period of the Plan

2.8.2 Elderly

For the elderly, the needs identified were for a day care centre, a nursing home and more sheltered housing. Planning permission has recently been granted for a 60 bedroom nursing home and for a change of use of the parochial centre to a day care centre.

Objective:	To support the provision of a day care centre for the elderly in Ballyhale
Objective:	To support the provision of a nursing home in Ballyhale

2.8.3 Healthcare

As set out in Section 7.15 of the County Development Plan 2002, it is the policy of the Council to facilitate the development by the South Eastern Health Board of a comprehensive range of health and social care services and in particular services for the elderly including the development of community, hospital, community nursing and day care services throughout the County. There is a modern Health Centre in Ballyhale with three doctors, a public health nurse and a chiropodist available to cover the area.

Objective:	To co-operate with the SEHB in the provision of any health care services for the village
Objective:	To support the provision of a dispensing chemist to cater for the needs of the villages

2.8.4 Childcare

According to the Guidelines for Planning Authorities on Childcare Facilities, "Government policy on childcare is to increase the number of childcare places and facilities available and to improve the quality of childcare services for the community". Section 3.5.1. of the County Development Plan sets out the policies of Kilkenny County Council in relation to childcare provision. Kilkenny County Childcare Committee, which is a sub-group of Kilkenny County Development Board have also published a Childcare Strategy 2002-2006, to "inform the development and delivery of quality services for children in the County" between 2002 and 2006.

⁴ Department of the Environment and Local Government, 2001, p. 3 *Childcare Facilities – Guidelines for Planning Authorities*, Stationery Office

⁵ Kilkenny County Childcare Committee, 2002 Childcare Development Plan 2002 - 2006

There is a private play school available in the National School, but there is no full day-care service available. The provision of quality childcare services will be facilitated and encouraged by the Council, in suitable locations. Regard will also be given to the Guidelines for Best Practice in the Design of Childcare Facilities issued by the Department of Justice, Equality and Law Reform.

Policy:	To ensure the provision of an adequate range of quality childcare facilities in appropriate locations
Objective:	To facilitate the development of a crèche in conjunction with the relevant statutory bodies and the local community on a suitable site within the village in line with the Guidelines for Planning Authorities on Childcare Facilities

3 DEVELOPMENT OBJECTIVES

3.1 Introduction

This section of the Proposed Plan sets out specific objectives for the development of Ballyhale. Some of the objectives can be carried out directly by the County Council, but in others, for which the Council is not directly responsible, the Council will have a facilitative role.

Achievement of the objectives for which the Council is directly responsible, will, in many cases be dependent upon adequate finance being made available to the Council from the Department of the Environment and Local Government and other sources. For many of the other objectives, a co-ordinated approach will need to be taken by both the Council and local community. The Council, through its Planning and Community and Enterprise Departments, intend to facilitate and build the capacity in the community to follow these objectives through.

Where possible, specific objectives are illustrated on the map accompanying this plan. However some objectives are not site specific and therefore cannot be illustrated on the map.

3.2 The Development Boundary

The development boundary for the town has been designated taking into consideration the following factors:

- The need to provide a compact and accessible village in accordance with the principles of sustainable development
- The existing built environment and road structure
- Potential population growth and demand for housing
- The need to offer locational choice and housing mix
- Proximity to existing and potential community and commercial facilities and the need to encourage sustainable growth
- Linkages (transport) to other larger settlements
- The level of provision of existing infrastructure
- Existing planning permissions

3.3 Land Use Zoning

The purpose of zoning is to indicate to property owners and the general public the types of development which the Council considers most appropriate in each land use category. The land use zoning objectives are detailed below and are shown on the Land Use zoning and specific objectives map. It is the intention of the Planning Authority that the zoning of particular areas for a particular use shall not in itself exclude other uses in that area provided they are compatible with the dominant use.

Zoning is designed to reduce conflicting uses within areas, to protect resources and, in association with phasing, to ensure that land suitable for development is used to the best advantage of the community as a whole.

It is important that any development that takes place within the area defined as the SAC does not adversely impact on the SAC which includes water quality. Therefore the nature and extent of development considered within the SAC lands will be determined by its likely environmental impact. The Council will consult with the Heritage Service of the DOEHLG and other relevant bodies with regard to any proposed development within the boundaries of the SAC designation.

In the following paragraphs:

- **Permissible uses** means a use, which is acceptable in the relevant zone. However, it is still the subject of the normal planning process.
- **Open for consideration** means a use which may be permitted where the Council is satisfied that the individual proposal or development will be compatible with the policies and objectives for the zone, and will not conflict with the permitted uses and also conforms with the proper planning and development of the area.

3.3.1 Residential

Objective: To protect and improve residential amenities and to provide for new residential development appropriate to the scale and character of Ballyhale.

<u>Permissible Uses</u>: Dwellings, open spaces, places of worship, community centres, halting sites, public service installations, playgroup or crèche, Nursing home.

Open for Consideration: Bed and breakfast establishments and guesthouses, lock up garages, retail shop of local convenience not more than 100m sq in gross area, hotel, public house, restaurant, use by owner or occupier of part of a private residence as a studio, for a light industrial activity, a clinic or surgery, professional office, or as a playgroup or crèche.

3.3.2 Low density residential

<u>Objective</u>: To provide for low density residential development appropriate to the scale and character of Ballyhale.

The maximum residential density to be permitted here shall be 5 dwellings to the acre.

Permissible Uses: Dwellings, open spaces

Open for Consideration: Places of worship, community centres, halting sites, public service installations, playgroup or crèche, Nursing home, Bed and breakfast establishments and guesthouses, lock up garages, retail shop of local convenience not more than 100m sq in gross area, hotel, public house, restaurant, use by owner or occupier of part of a private residence as a studio, for a light industrial activity, a clinic or surgery, professional office, or as a playgroup or crèche.

3.3.3 Village Centre

<u>Objective</u>: To provide for the development and improvement of appropriate village centre uses and allow for the development of Ballyhale as a focus for local services, sustaining and strengthening its role as a population centre.

The purpose of this zone is to protect and enhance the centre of Ballyhale and to provide for and improve retailing, residential, commercial, office, cultural and other uses appropriate to the centre of a village. It will be an objective of the Council to encourage the development of backlands. Generally two storey buildings will be preferred.

<u>Permissible Uses</u>: Dwellings, retailing, retail warehousing, wholesale outlets, offices, public buildings or places of assembly, cultural or educational buildings, recreational buildings, halting sites, hotels, motels, guest houses, clubs, private garages, open spaces, public service installations, medical and related consultants, restaurants, public houses, car parks, halls or discotheques, and other uses as permitted and open for consideration in residential zoning.

Open for Consideration: workshop or light industry

3.3.4 Recreation, Amenity and Open Space

Objective: To preserve, provide and improve recreational open space.

Permissible Uses: Open space

<u>Open for Consideration</u>: Sports clubs, recreational buildings, stands, pavilions, agricultural uses, public service installations.

3.3.5 Community Facilities

Objective: To protect, provide and improve community facilities.

<u>Permissible Uses</u>: Educational, religious and cultural facilities, public buildings, créches, schools, churches, hospitals, convents, community centres and halls, school playing fields, colleges, orphanages, hostels, halting sites, cemeteries, libraries and medical centres, nursing homes

<u>Open for Consideration</u>: Public service installations, Village Centre uses which would not conflict with the other objectives of the Plan and which would be in accordance with the proper planning and sustainable development of the area.

3.3.6 Industrial/Warehousing

Objective: To provide for industrial and related uses.

<u>Permissible Uses</u>: Industrial premises and ancillary offices, open spaces, warehouses, car and heavy vehicle parks.

<u>Open for Consideration</u>: Petrol filling stations, service stations, car showrooms, advertisement structures, wholesale premises, public service installations, play school/creche.

3.3.7 Transitional Areas

While the zoning objectives indicate the different uses permitted in each zone, it is important to avoid abrupt transitions in scale and use at the boundary of adjoining land uses zones. In these areas, it is necessary to avoid developments, which would be detrimental to the amenities of the more environmentally sensitive zone. For instance, in zones abutting residential areas particular attention must be paid to the uses, scale and density and appearance of development proposals and to landscaping and screening proposals in order to protect the amenities of these residential areas.

3.4 Specific Objectives

As a result of the discussion under each of the eight headings as outlined in Section 2, certain objectives have been formulated. The objectives under each heading are set out below, in table form, in addition to the expected time frame for their realisation and the agencies responsible for their implementation.

3.4.1 Housing and Population

Specific Objective	Map Ref	Action By	Funding and Support Services	Time scale
To protect the residential amenity of existing dwellings	H1	Local Authority through the development control process	Developers, landowners and local authority through the development control process	Ongoing from adoption of plan
To ensure a high standard in design, layout, provision of open space, landscaping and variation in house type and size in new residential developments	H2	Developers, Landowners and Local Authority	Developers, Landowners and Local Authority through development control process	Ongoing from adoption of plan
To have a good social mix in new residential developments providing a range of unit types/sizes	Н3	Developers, landowners and local authority	Developers, landowners and Local Authority through development control process	Ongoing from adoption of plan
To control development of one off houses on the fringes of the Ballyhale development area in order to maintain a clear line between the built up area and the rural countryside	H4	Local Authority	Local Authority	Ongoing
To encourage the provision of landscaped pedestrian and bicycle links between and within residential areas and the village centre	H5	Developers, landowners and local authority	Developers, landowners and local authority	Ongoing from adoption of plan
To implement the Housing Strategy contained in appendix A of the County	Н6	Local Authority	N/A	Ongoing from

Development Plan 2002				adoption of
To ensure that an adequate amount of land is included in the development boundary of the village to cater for its expansion over the period of the plan	H7	Local Authority	N/A	Ongoing from adoption of plan
To encourage planned housing development of serviced lands within the development boundary. The Planning Authority will require that serviced/serviceable lands will be developed in depth and at sustainable densities. The use of degraded or brown field sites will be preferred and utilised where possible in order to improve the environmental character of the village	Н8	Developers, Landowners and local authority	Developers, landowners and local authority through the development control process	Ongoing from adoption of plan
To ensure that infill development is contextually compatible as is outlined in Appendix 4	H9	Developers, landowners and local authority	Developers, landowners and local authority	Ongoing from adoption of plan
To redevelop derelict sites for social and affordable housing as the opportunity arises	H10	Local authority, landowners	Local authority	Ongoing from adoption of plan
To ensure the maintenance and preservation of housing within the village centre, and to encourage continued residential use of upper floors. To encourage the building of new infill development where vacant plots exist	H11	Developers, landowners and local authority	Developers, landowners and local authority through the development control process	Ongoing from adoption of plan
To encourage sensitive conversion to residential or tourist accommodation use of historic structures, including old industrial buildings, whose original use has become redundant	H12	Local authority and developers, community organisations, Heritage Service, DoEHLG	Local authority and developers, community organisations, Heritage Service, DoEHLG	Ongoing from adoption of plan
To zone an area of land for the sale of serviced sites for the development of large, detached, low density dwellings	H13	Local authority	Landowners and developers	Ongoing from adoption of plan
To assess any new development having regard to the development potential of adjoining land	H14	Local authority	Landowners and developers	Ongoing from adoption of plan
To ensure the integration of adjoining residential schemes, where appropriate, in relation to pedestrian and cycleway links, public open space provision and scheme layout	H15	Local authority, landowners and developers	Developers, landowners and local authority through the development control process	Ongoing from adoption of plan

3.4.2 Infrastructure

Specific Objective	Map Ref	Action By	Funding and Support services	Time scale
To secure the upgrading of all water	I1	Local Authority	Local Authority,	Ongoing

	1	T	D.EHI C	C
services through agreements with			DoEHLG,	from
developers and/or landowners as			developers,	adoption of
appropriate	70	× 1.4.1.1.	landowners	plan
To maintain and improve sewerage	I2	Local Authority	Local Authority	Ongoing
services			& DoEHLG	from
				adoption of
				plan
To prohibit the connection to the	I3	Local authority	Local authority	Ongoing
sewerage system of any proposed		through the		from
development out of phase with the		development		adoption of
overall development of the village or		control process		plan
where the existing services are				
committed for other development				
To preserve free from development the	I4	Local authority	Local authority,	Ongoing
way leaves of all public sewers		through the	developers,	from
		development	landowners	adoption of
		control process		plan
To provide sufficient water to serve all	I5	Local authority	Local authority,	Ongoing
lands zoned for development in this			DoEHLG	from
plan				adoption of
				plan
To continuously monitor water quality	I6	Local authority	Local authority	Ongoing
in the area to ensure the maintenance				from
of high water quality standards				adoption of
				plan
To preserve free from development the	I7	Local authority	Local authority,	Ongoing
way leaves of all public water mains		through the	developers,	from
The state of the s		development	landowners	adoption of
		control process		plan
To obtain the necessary funding for	18	Local authority,	Office of Public	Medium
the completion of an expert study into	10	Office of Public	works	term
the ongoing flooding problems being		works		
experienced in Ballyhale and the		WOIRS		
remedial defence works required to				
prevent its reoccurrence in the future				
To ensure Ballyhale has an adequate	I9	Local authority	Local authority,	Ongoing
solid waste collection system			private waste	from
sona waste concentin system			collectors	adoption of
			2311001015	plan
To relocate the recycling bins at	I10	Local authority	Local authority,	Short term
Knocktopher to a more appropriate	110	Local additiontry	local community	Short term
location, with the agreement of the			10cui community	
local community				
To continue to work with and	I11	Local authority,	Local authority,	Ongoing
encourage the prevention,	111	local community	DoEHLG, local	from
minimisation, re-use, recycling and		10cai community	community	
			Community	adoption of
safe disposal of waste in line with the				plan
South East Regional Waste				
Management Plan	l			

3.4.3 Employment and Economy

Specific Objective	Map Ref	Action By	Funding and Support services	Time scale
To encourage job/employment	E1	Local Authority,	Local authority,	Ongoing
creation initiatives on appropriately		BNS, Enterprise	BNS, Enterprise	from
zoned and serviced land		Ireland, IDA,	Ireland, IDA,	adoption of

		Landowners, developers	CEB, landowners and developers	plan
To facilitate, or assist in identifying agencies which can facilitate, community-led job creation schemes	E2	Local authority, BNS, Enterprise Ireland, IDA, Landowners and developers	Local Authority, BNS, Enterprise Ireland, IDA, CEB, landowners and developers	Ongoing from adoption of plan
To have all new industrial developments appropriately landscaped and screened	E3	Local authority in conjunction with developers	Developers	Ongoing from adoption of plan
To encourage the upgrading and expansion of existing retail outlets and the development of new outlets in the village centre to serve local need	E4	Local authority, landowners and developers	Local authority, landowners and developers	Ongoing from adoption of plan
To facilitate and encourage the development of facilities catering for tourists in Ballyhale	E5	Kilkenny Tourism, SERTA, Local authority, local community, developers	Kilkenny Tourism, SERTA, CEB, Local authority, local community	Ongoing from adoption of plan

3.4.4 Education and Training

Specific Objective	Map Ref	Action By	Funding and Support services	Time scale
To co-operate with the Department of Education in the provision of an adequate number of school places to serve the needs of the village's population	E & T1	Local authority, school, in conjunction with the Department of Education	Department of Education	Ongoing from adoption of plan
To support the provision of an appropriate level of service for school transport	E & T 2	Ballyhale National School, community, Department of Education	Department of Education/ Private bus operator, local authority, Ballyhale School	Ongoing from adoption of plan
To facilitate the development of educational opportunities and facilities to meet the needs of the existing and future population	E & T 3	Local authority, school, in conjunction with Department of Education	Department of Education	Ongoing from adoption of plan
To support the continuation of the FÁS Community Employment Scheme or other equivalent/replacement scheme	E & T 4	FÁS, Department of Enterprise, Trade and Employment	FÁS, Department of Enterprise, Trade and Employment	Ongoing from adoption of plan

3.4.5 Transport

Specific Objective	Map Ref	Action By	Funding and Support services	Time scale
To require appropriate public lighting as part of any new residential development	T1	Local authority through development control process	Developers	Ongoing from adoption of plan

To improve the provision of footpaths leading from the village centre to Scoil Phádraig	T2	Local Authority, landowners, developers	Local authority, landowners, developers	Medium term
To examine the provision of a safe pedestrian and cycleway linkage between Ballyhale and Knocktopher	Т3	Local authority, landowners, Tidy Towns, Development association	Local authority, landowners, Tidy towns, Development Association	Medium term
To investigate how a safe pedestrian crossing facility can be provided on the Main road in the village having regard to the need criteria and financing	T4	Local authority, NRA	Local authority and NRA	Medium term
To review the speed limits in Ballyhale during the period of this Plan	T5	Local authority, NRA	Local authority, NRA	Medium term
To design and implement a traffic calming scheme in Ballyhale in conjunction with the National Roads Authority	Т6	Local authority, NRA	Local authority, NRA	Medium term
To implement a safe car-parking system at both Ballyhale National School and Scoil Aireagail	Т7	Local authority, Ballyhale National school, Scoil Aireagail	Ballyhale National School, Scoil Aireagail	Medium term
To provide for appropriate pedestrian and cycleway linkages between all new and existing developments	Т8	Local authority, developers through development control process	Local authority and developers	Ongoing from adoption of plan
A pedestrian/cycle linkage shall be provided to link the open space area to the west of Main street and rear of the church through the land to the northwest back out to Main street as indicated on the zoning objective map	Т9	Local authority, developers through development control process	Local authority and developers	Ongoing from adoption of plan
To co-operate with bus operators to improve the safety and comfort of the existing bus stop	T10	Local authority and bus operators	Bus operators	Medium term

3.4.6 Community Facilities – Recreation

Specific Objective	Map Ref	Action By	Funding and Support services	Time scale
To provide quality open space to meet the needs of the existing and future population	R1	Local authority, landowners and Developers	Local authority and Developers	Ongoing from adoption of plan
To ensure that all residential developments address adjoining open space to provide for their passive supervision	R2	Local authority, developers through development control process	Local authority and developers	Ongoing from adoption of plan
To enhance and protect the quality of the stream, whilst maximising its amenity potential	R3	Local authority, Tidy Towns, Residents' associations, development Associations	Local authority, Tidy Towns, Residents' associations, development Associations	Ongoing from adoption of plan
To protect the banks of the stream and develop a river walk along it, in	R4	Local authority, Tidy Towns,	Local authority, Tidy Towns,	Ongoing from

conjunction with the relevant statutory		Residents'	Residents'	adoption of
bodies and voluntary groups		associations,	associations,	plan
		development	development	
		Associations	Associations	
To prepare an Amenity scheme for the	R5	Local authority,	Local authority,	Long term
Park during the period of this plan		development	BNS	
		association		
A pedestrian/cycle linkage shall be	R6	Local authority,	Local authority,	Long term
provided to link the open space area to		development	developers,	
the west of Main street and rear of the		association	landowners	
church through the land to the				
northwest back out to Main street as				
indicated on the zoning objective map				
To ensure the maximisation of the	R7	Local authority,	Local	Ongoing
Community Centre as a facility for the		local community	community	from
community				adoption of
				plan

3.4.7 Amenity Enhancement

Specific Objective	Map Ref	Action By	Funding and Support services	Time scale
To seek the conservation and protection of the buildings listed in the Record of Protected Structures	A1	Local Authority, Heritage Service, DoEHLG, Landowners	Local authority, Heritage Service, DoEHLG, landowners	Ongoing from adoption of plan
To have regard to the recommendations of the Department of the Environment, Heritage and Local Government, concerning archaeological assessment and the monitoring of excavations during construction, in considering development proposals which would affect any archaeologically designated sites		Local Authority, Heritage Service, DoEHLG, Landowners	Local Authority, Heritage Service, DoEHLG, Landowners	Ongoing from adoption of plan
To improve the quality of bins in the village through maintenance and/or replacement	A2	Local authority, Tidy Towns, Residents' associations, Development Association	Local Authority, Tidy Towns, Residents' associations, Development Association	Ongoing from adoption of plan
To implement the provisions of the Litter Management Plan	A3	Local authority, Tidy Towns, Residents' associations, Development Association	Local authority, Tidy Towns, Residents' associations, Development Association	Ongoing from adoption of plan
To examine the feasibility of enhancing the streetscape in the centre of the village by narrowing the main carriageway, extending the footpath and incorporating designated car parking bays and trees, defined by attractive kerbing and surface materials	A4	Local authority, NRA, Tidy Towns, Development Association	Local authority, NRA, Tidy Towns, Development Association	Long term
To maintain the traditional water pump as a historic feature of interest in	A5	Local authority, Residents'	Local authority, Residents'	Ongoing from

the streetscape		association, Tidy Towns, Development Association	association, Tidy Towns, Development Association	adoption of plan
To seek the undergrounding of all utility cables in the village centre	A6	Local authority, service providers	Local Authority, service providers	Medium term
To preserve the character of the village, with control of shopfronts and advertising	A7	Local authority through development control process	Local authority, developers, shop owners, businesses	Ongoing from adoption of plan
To seek the removal of the billboards, which block the view of the Church, on the Waterford approach into the village	A8	Local authority	Local authority and landowner	Ongoing from adoption of plan
To adopt a uniform and consistent approach for the integration of the stream into future developments fronting onto Main street	A9	Local authority, developers through development control process	Local authority, developers	Ongoing from adoption of plan
To require appropriate planting of semi-mature trees, using native species where possible, in any new development and to preserve and augment existing mature trees and hedgerows	A10	Local authority, developers	Local authority, Tidy Towns, Residents' associations, Development Associations	Ongoing from adoption of plan
To retain the trees as identified in the zoning objectives map except where their removal is due to the interests of public safety and good design or the trees are in an unhealthy state	A11	Local authority, developers, landowners, Tidy Towns, Development Association	Local authority	Ongoing from adoption of plan
To encourage the appropriate planting of semi-mature trees along Main street	A12	Local authority, developers, Tidy towns, development association	Local authority, developers, Tidy Towns, Development association	Medium term
To ensure the protection and/or conservation as appropriate of the non designated sites outlined as areas of ecological interest in the plan and to control development which would be inimical to the preservation or conservation of their essential character	A13	Heritage service of DOEHLG, local authority, landowners, developers	Heritage Service of DOEHLG, Kilkenny tourism, SERTA, An Bord Fáilte, BNS	Ongoing from adoption of plan

3.4.8 Community Supports – Social Services

Specific Objective	Map Ref	Action By	Funding and support services	Time scale
To maintain the role of Ballyhale as a local market centre for its rural catchment area and to enhance its role as a centre to service its anticipated expansion during the period of the Plan	S1	Local authority, local retailers	Local authority, local retailers	Ongoing from adoption of plan
To support the provision of a day care centre for the elderly in Ballyhale	S2	Local authority, SEHB, developers	Local authority, SEHB	Long term

To support the provision of a nursing home in Ballyhale	S3	Local authority, SEHB, developers	Local authority, SEHB	Long term
To co-operate with the SEHB in the provision of any health care services for the village	S4	Local authority, SEHB	SEHB	Ongoing from adoption of plan
To support the provision of a dispensing chemist to cater for the needs of the villages	S5	SEHB, local authority, local community	SEHB, local community	Long term
To facilitate the development of a crèche in conjunction with the relevant statutory bodies and the local community on a suitable site within the village in line with the Guidelines for Planning Authorities on Childcare Facilities	S6	Local authority, local development association, County childcare committee	NDP, County childcare committee, local authority, Department of Justice	Short term

3.5 Implementation

The realisation of these objectives over a period of time will, it is felt, significantly benefit the village, ensuring its orderly development and improvement.

The achievement of the objectives will be dependent on the availability of finance and the inclusion of the objectives in the work programmes of the County Council and the responsible agencies. The local community, through local associations such as Residents Associations and Tidy Towns, can play a huge role in contributing to the achievement of some of the objectives above. Kilkenny County Council's policy will be to facilitate and aid local organisations in this capacity.

This is intended to be an integrated plan, and the progression of formulating objectives from issues identified in the public consultation is the first step in enabling an integrated approach to implementation. Kilkenny County intends to fully participate in an Inter-Agency Working Group and to co-operate with other development and community agencies, such as Barrow Nore Suir Development to secure the implementation of this plan.

4 DEVELOPMENT CONTROL

4.1 Introduction

The purpose of this section of the Proposed Plan is to ensure a high standard of design, layout and function for all new development, to conserve what is good in the existing built and natural environment, and to protect the amenities of the town.

In general, the development standards as outlined in Chapter 10 of the County Development Plan, 2002 will be adhered to in Ballyhale with the following stipulations attached. Where there is a conflict between the County Development Plan standards and the Ballyhale Plan the latter shall take precedence.

4.2 Design Guidance Principles

The aim for new development should be to enhance the traditional character of the village streetscape. This section of the plan, combined with Appendix 1, Urban Design Guidelines on Future Development is aimed at giving landowners, developers and their architects a clear view as to how the design of new development should be considered. It will also be used by the Planning Authority when judging planning applications in the village.

When designing for new building, consideration should be given to the existing building fabric, for it is the existing pattern and appearance of these buildings, related to the unique history and morphology of a place, that makes one village or town different from the next. The building fabric therefore is a reflection of the character of a place and if we permit this character to be eroded, either through dereliction, decay and/or demolition and replacement with insensitive new build, then we erode the uniqueness of the place.

Therefore, where possible, consideration should always be given to building conservation. Where conservation is not possible, as in cases where there is already a gap in the streetscape, or where a conservation architect or other specialist in the area considers a building as structurally unsound or prohibitively expensive to merit conservation, then consideration will need to be given to designing a new building. Detailed design guidance on new development is given in Appendix 1.

4.3 Design Elements in Ballyhale

Streetscape refers to the look of a particular road, regarding the arrangement and design of plots, buildings and materials, roads and footpaths, street furniture, open spaces and planting. Attractive and coherent streetscapes happen when all of these features reinforce and work with one another.

4.3.1 Building line and Boundary Treatment

The road width varies along the Main street, and therefore the building line and the carriageway don't always match up, (the distance between opposing buildings

frequently being much greater than the actual carriageway), giving a subtle interest to the overall streetscape, particularly on street bends, which is not instantly recognised.

In general, the street is reasonably wide, allowing cars on the east side of the street to be parked perpendicular to the road. The use of kerbing, stone setts and/or alternative paving materials could give greater definition to the streetscape, including designated spaces for car parking, tree planting, seating and footpaths.

In some cases the building line will be almost perfectly straight. Typically however, the building line will be almost continuous, but will also be continuously deflecting, with subtle twists and turns. New infill development should respect this pattern and acknowledge it in its design. Where a new infill opportunity spans across two traditional plots (as a result of plot amalgamation), the new design should consider reintroducing a deflection. See Appendix 4.

Traditionally a set-back in building lines was reserved only for important civic buildings, such as Churches, libraries and other institutional buildings, and occasionally important town houses. The preferred option for infill development will be where the building line is re-established and backlands opened up for more comprehensive development, such as residential townhouses, apartments and/or offices.

4.3.2 Height and roofs

Most buildings within the centre of the village are two storey in height, although actual heights can vary considerably within the range. The number of storeys is not a good judge of building heights. This is a very important principle of the Irish streetscape, as reflected in Kilkenny's villages. This feature and the chimneys introduce a strong rhythm in the streetscape and should be acknowledged in new designs. This diversity does not disrupt the harmony of the streetscape because of the consistency in the other elements. The variety of rooflines convey a feeling of diversity, but unity is provided by their common domestic scale and common characteristics.

Roofs are mainly of a traditional pitch, made of slate, though a few buildings have red ridge tiles.

4.3.3 Materials

All buildings in Ballyhale are rendered, (the notable exception being the Church tower and one of the public houses which has been stripped of its plaster/dashing) and most of these have a painted finish. Most of the buildings have a simple, traditional finish and do not tend to be decorated or detailed to any great degree, though a few of the buildings present decorative quoins and pseudo hood mouldings over windows, and at least one has polychromatic brick work on chimneys. Red brick is commonly used in chimneys.

4.3.4 Proportions

A typical street consists of a series of vertically proportioned units linked together. Large developments should be subdivided into a series of bays, especially at ground floor level, to be more in keeping with the pattern of the existing street frontage.

Traditionally, plots in towns and villages are relatively long and narrow, reflecting medieval burgage plots. This is reflected in the facades of buildings and their narrow widths along the street front. Development that extends over more than one historic plot should address the plot through design, with variations in façade composition that echo the historical plot pattern. (See Appendix 4)

Long horizontal lines look out of place and should be avoided; a fascia which extends across several bays should be broken up by pilasters or other vertical divisions. Strong emphasis at fascia level to form a distinct divide between ground and upper storeys is an important feature of streetscapes and should be included in any new development.

4.4 New Residential Development

The aim for greenfield sites on the edge of the existing built up area should be for the extension of spaces which are in harmony with the village character, and schemes should mainly be urban in form as opposed to suburban.

Where land is being developed for housing the following will be required to be incorporated:

- All new buildings should be in harmony with existing old buildings in terms of architectural style and should reflect the style and materials of the older character of buildings within the village.
- The pattern of existing forms within the area where development is to be located should be used as a stimulus for creative adaptation so that it will fit more appropriately with the overall character of the village.
- Careful consideration shall be given to the design of components (such as doors, windows and the height, pitch and ridges of roofs) which should have regard to those already present in the vicinity of the site. This is particularly important with regard to the redevelopment and alterations to existing buildings which should strictly reflect the original building's characteristics in proportions of windows to walls and in the design of the roof.

New development shall seek to:

- Reflect the local development patterns
- Avoid substantial repetition of one house type
- Respect the local characteristics and context of the site
- Respond to typical setting and garden forms of the town
- Refer to local buildings and variety of proportions and design.
- Refer to local distinctive details and materials
- Provide adequate privacy for individual houses, flats etc
- Provide adequate provision for car parking, open space, landscaping and planting
- integrate with existing development and the preservation of features on site

4.4.1 Building Layout and Orientation

It is intended to create a coherent and environmentally comfortable public realm throughout Ballyhale. Accordingly, proposed layouts shall optimise solar orientation to both adjoining buildings and outdoor spaces. Layouts shall also have careful regard to prevailing wind direction with a view to reducing wind speeds in outdoor areas.

It is an aim to discourage the enclosure and isolation of individual housing estates and to promote the physical and social connectivity in a permeable network of streets and public spaces. Layouts shall promote this connectivity between phases of development. Large residential areas shall be broken into small functional and visual groups, which fulfil a social and aesthetic need for identity.

Long straight roads are not desirable in residential estate developments. Estate roads should incorporate gentle curves and physical traffic calming measures within the estate should be included at the planning application stage.

The provision of services and road layout of the development must have regard to 'Recommendations for Site Development Works for Housing Areas', Department of the Environment and Local Government.

All new residential development should take full account of the characteristics of the natural and built environment of the site, the views and vistas to and from the site, and its surrounding areas.

Passive supervision of the Public Realm is the most consistent and effective means of preventing anti-social behaviour. All public open spaces (hard and soft landscaped) shall be overlooked by adjoining accommodations to ensure passive surveillance. Back-land spaces, rear access lanes, blind corners and long side-garden walls shall be avoided so as to minimise the risk of anti-social activity.

Layouts, which give priority to the pedestrian and cyclists, will be encouraged. This can be achieved in smaller developments through shared surfaces for pedestrians and vehicles. Well-lit pedestrian links, separate from the main carriageways should be provided within the estate. These links should be overlooked as far as possible by dwellings and right angled bends should be avoided for security reasons.

Where large residential schemes are proposed, they shall be broken into small functional and visual groups, which fulfil a social and aesthetic need for identity. These shall be designed to create safety for young children, facilitate social interaction and introduce a variety into the visual environment whilst avoiding a monotonous repetitive type development. Each group of houses should have its own visual identity, variation being achieved by layout, including building lines, house design, colour and hard and soft landscaping. New development designs should avoid monotonous repetition by inclusion of subtle variation.

4.4.2 Density

There is no set maximum or minimum density recommended. A high standard of architectural design and layout will be required in residential developments. The Council will seek to ensure that new developments have an individuality and a sense of place which is generated by the interaction between the physical characteristics and features of the site and its surroundings and the layout, landscaping and design of the new housing. It is the policy of the County Council that this high standard should not be diluted in newly constructed developments and that designs and layouts will be welcome which pay regard to the qualities and appearance of the existing area.

In determining suitable density, the character and amenities of the site and of the surrounding area will be considered along with the need for a variety of site sizes and house designs to encourage social mix and choice. In infill sites or in areas adjacent to the village centre, higher densities will be permitted subject to exceptional quality of design and finishes, proper provision for active and passive recreation and good living conditions, including privacy and adequate natural light, within each accommodation unit.

Regard should be had to 'Residential Density – Guidelines for Planning Authorities', Department of the Environment and Local Government, September 1999. This states (Par. 3.6.2) that on serviced lands in towns or villages not served by quality public transport, increased densities would be acceptable if they contributed to the enhancement of town or village form such as by reinforcing street patterns or assisting in the re-development of backlands.

As there will be no set minimum or maximum density specified in the Plan, the emphasis will be on providing a quality housing environment based on innovation and a design led approach.

In preparing applications for housing developments, designers and developers alike are advised to consult relevant publications for guidance such as

- *Guidelines for Planning Authorities*, Department of the Environment and Local Government, September 1999,
- Essex Design guidelines for Residential and Mixed use areas by Essex County Council and Essex Planning Officers Association, 1997.

4.4.3 Design

A variety of house types in developments of multiple housing will be encouraged with variations in house size, colour, materials, and designs.

In support of the Council's policy of reducing social exclusion, the Council will encourage developers to have regard to the requirements of people with disabilities, the elderly, and children in the supply, design and layout of residential development.

The design of dwellings should bear a relationship to the existing fabric of the settlement of Ballyhale. Natural features or landmarks such as mature trees or vistas should help to determine the layout and orientation of the housing. The creation of 'land marks' within the estate, whether through retention of existing features or by the introduction of new features will be encouraged.

New development must recognise and be sympathetic to the existing village and help to renew the specific architectural traditions of the area as outlined above.

4.4.4 Ecology & Bio-diversity

Design layouts should aim to enhance and protect the biodiversity resources of the village. This can be achieved through the following:

- i. Retain and enhance existing vegetation including trees, shrubs and hedgerows, wherever possible and incorporate into the development. Under the Wildlife (Amendment) Act, 2000, it is prohibited, with certain exemptions, to remove or cut hedgerows during the bird breeding season of March 1st to 31st August.
- ii. Networks of wildlife sites are more ecologically valuable than isolated wildlife areas. Where possible create linking corridors of habitats.
- iii. Where possible, use native species. Trees and shrubs that grow naturally in the surrounding countryside are often the best choice for the village. A list of native trees and shrubs, with planting guidelines is contained in Appendix 3.
- iv. Where possible, use plants of local provenance (i.e grown locally rather than imported)
- v. Tree and shrub species with berries are important for wintering birds
- vi. Trees and shrubs which support a high biomass of insects in summer are important for breeding birds
- vii. Where appropriate avoid the culverting of watercourses and provide new water areas.
- viii. Where possible, set aside maintenance free areas and avoid or limit the use of herbicides and pesticides

It is important that any development that takes place within the area defined as the SAC does not adversely impact on the SAC which includes water quality. Therefore the nature and extent of development considered within the SAC lands will be determined by its likely environmental impact. The Council will consult with the Heritage Service of the DOEHLG and other relevant bodies with regard to any proposed development within the boundaries of the SAC designation.

4.4.5 Car Parking

Car parking shall be carefully designed to integrate successfully into its location in terms of layout, surface treatment and screen planting. New development will normally be required by the Planning Authority to provide adequate off-street car parking facilities.

Communal car parking arrangements will also be acceptable in residential developments. For security reasons, car parking should always be overlooked by housing. There should not be an excessive amount of car parking grouped together. The visual impact of large areas of car parking can be reduced by the judicious use of screen planting, low walls and the use of textured or coloured paving for car parking bays.

4.4.6 Public Open Space

Public open space is one of the key elements in defining the quality of the residential environment. It provides passive as well as active amenity and has important ecological and environmental aspects. In calculating the area of open space, the area of roads, grass margins, roundabouts, footpaths, left over area, backlands, and visibility splays shall not be taken into account.

The Council will normally expect all open space provision to take account of the following principles:

- Open space should be provided in a comprehensive and linked way, designed as an integral part of the development.
- Areas should be of a demonstrated recreational or amenity value. Small dysfunctional open spaces should be avoided.
- Wherever possible, the majority of open space should be multi-functional. Areas for informal amenity and children's play should be combined.
- Areas should be easily and safely accessible from all dwellings which the space is designed to serve
- The design, location and appearance of open space areas should have regard to the amenities of nearby dwellings, for example, areas where children may play should normally be overlooked by the fronts of nearby dwellings to provide for maximum surveillance and overlooking
- Public open space areas should not be located so close to adjoining dwellings so as to cause undue noise or nuisance to existing or proposed residents
- Attractive natural features should be protected and incorporated into open space areas. Tree planting should normally form an integral part of such open space areas. The use of native species, appropriate to the area should be used where possible. A list of native trees and shrubs, with planting guidelines is contained in Appendix 3.
- Existing trees and hedgerows should be retained wherever possible and incorporated into the development.

To ensure implementation of open space provision the Council will attach appropriate planning conditions to permissions, and where necessary will enter into agreements with developers. These will provide for the laying out and landscaping of open space areas in accordance with a detailed scheme to be agreed with the Council.

Reduced provisions may only be acceptable in urban locations where there are more sustainable patterns of development and maximum use can be made of urban land or redevelopment schemes where open space is already available. With relatively high densities such as flats, townhouses or apartments, good quality landscaped open space should be provided.

Open space provision for smaller residential developments and schemes catering for special needs such as accommodation for the elderly will be considered more flexibly on its merits and having regard to the requirements of likely future residents.

Developers may also be required to provide an equipped children's playground in association with open space provision where a development scheme would be greater than 800 metres from an existing easily accessible equipped children's playground.

Adequate areas of open space should be an integral part of any new residential development to meet the needs generated by that development. The overall standard of 2.4 hectares per 1000 population will normally be applied in assessing proposals for open space for children's play and informal amenity. In developments which are adjacent to and provide for easy access to significant areas of existing public open space a lesser standard of provision may be acceptable. This relaxation will only be considered where the developer pays a financial contribution towards the improvement of the existing public open space so as to improve its quality and carrying capacity.

It is an objective of the Council to secure a high quality of design, layout and landscaping in all new residential developments consistent with the Residential Density Guidelines.

Integrated, pleasant, attractive and landscaped open space should form an intrinsic element of new residential development. The precise location, type and design of open space should be negotiated with developers according to the specific characteristics of the development, the sites and its context. All open spaces proposed by developers should be designed and set out by <u>suitably qualified landscape</u> <u>architects or similar design professionals</u> so as to ensure a high standard and consistency with good design and layout practice.

Developers should consider providing a variety of open spaces. Both formal and informal semi-natural areas should be provided, such as wetlands, woodlands, meadows, green corridors as well as formal gardens and seating areas. These elements work best as part of a structure to the provision of open space.

4.4.6.1 Management plan for Public Open Space

Developers will be required to make suitable provision for the future management and maintenance of open space required under this policy, where spaces and facilities are not taken in charge by the Council, either through management companies or agreements with the planning authority.

4.4.7 Private Open Space

An adequate amount of private open space should be provided within the curtilage of each dwelling. In general the requirement will be 60 to 75 sq.m minimum for 3/4/5 bedroomed houses in order to ensure that most household activities are accommodated and at the same offers visual delight, receive some sunshine and encourage plant growth. A standard of 22 metres will normally be required between directly opposing first floor windows. However where adequate levels of privacy are provided this depth may be reduced.

The boundaries of rear gardens should generally be provided with a permanent durable barrier with a minimum height of 1.4 metres. Where rear gardens back onto public areas, excluding a public roadway, this height should be increased to 1.8 metres.

4.4.8 Integration of Residential Developments

In assessing any new development in Ballyhale, the Council may have regard to the development potential of adjoining land and will assess any application, with a view to providing for the development of these lands in an integrated manner.

This applies to any land parcel, and relates to all aspects of development including open space provision, access arrangements and pedestrian and cycle links. The distinction between residential schemes should be maintained by the use of design and detailing, to give each its own distinct identity.

4.4.9 Serviced sites

A site has been designated in the village for the development of serviced sites. This site would provide for the development of sites for individuals seeking to build their own homes on large plots, and should provide for a range of house types and sizes. Maximum recommended densities for this zoning would be in the range of two to five to the acre, depending on the quality of design. The applicant for site development will be required to produce a house design brief in consultation with the Council which should be prepared by a qualified architect (RIAI or equivalent). The applicant for site development will also be required to seek permission for "other relevant works" which will include works additional to roads and services – i.e. common landscaping, building platform formation etc..

For any such development, there should be a continuity of design in terms of scale, compatibility and general harmony. Applicants will also be expected to employ the services of qualified architects (RIAI or equivalent) when applying for individual houses. No house should exceed 7.5 metres in height.

4.4.10 Road and Estate Names

The naming of residential developments shall be approved by the County Council. The names of residential developments shall reflect local and Irish place names for the locality as far as possible. No development work or advertising of housing schemes shall be allowed until the name has been agreed with the Planning Authority.

4.4.11 Services

All services including electricity, public lighting cables, telephone and television cables shall be provided underground in new housing developments. Provision should be made for the unobtrusive siting of transformer stations, pumping stations and other necessary service buildings.

4.4.12 Apartments/Duplex Style

In general apartments will be required to have the following minimum floor areas

Apartment Type	Minimum Floor Area
One Bed	46 m2
Two Bed	65 m2
Three Bed	93 m2

The internal dimensions of all rooms should be proportioned to allow for an adequate space for normal living purposes. The shape and layout of rooms should maximise the amenity of residents.

All living room, kitchens and bedrooms should minimise overlooking of adjoining/adjacent residences and should be so located so to avoid facing towards nearby high boundary or gable walls.

4.4.13 Access for People with Disabilities

Access requirements for physically disabled persons should be incorporated into the design of buildings and layouts of developments likely to be used by the general public and will be a material consideration of the Planning Authority in assessing applications.

Developers should have regard to the criteria set out in the following in the preparation of development proposals

- Access for the disabled minimum design criteria, published by the National Rehabilitation Board
- Part M of the Building Regulations 1997 to 2000
- Buildings for Everyone Access and uses for all the citizens, by the National Rehabilitation Board, 1998.

The needs of people with disabilities should be taken into account in the design and construction of footpaths and parking areas. Footpaths in private commercial and housing developments and public housing developments shall be dished at junctions. Parking areas should make provision for spaces for disabled drivers and such spaces should be located in the most convenient locations for ease of use.

Tactile indicators are becoming increasingly more common. Tactile paving surfaces can be used to convey important information to visually impaired pedestrians about their environment. The provision of tactile surfaces for the visually impaired in all developments will be encouraged.

4.5 Car parking and Loading

Kilkenny County Council may modify the requirements of loading and unloading facilities in any particular case where it considers it would be in the interests of proper planning and sustainable development of the area to do so. Parking and service spaces must be located on site so as to prevent street obstruction and should be located where possible to the rear and side of the buildings and in such a manner to ensure minimal impact on the amenity of adjoining properties.

Where a number of uses are contained within one development, the various uses shall be separated and the overall parking requirements for the development shall be assessed relative to each separate use in order to compute the overall parking requirement for the development (e.g. in a hotel the function rooms, bars etc. shall be assessed as separate from the bedroom provision).

In addition to the above requirements, developers will be required to provide and maintain loading and circulation facilities sufficient to meet the likely demand of each development.

Car Parking Standards for Various Land Uses

Land Use Parking Spaces per Unit

Dwelling House A minimum of 1 car space per dwelling unit

(Residential areas) 0.25 per dwelling for visitor parking

Flat or Bed-sitter 1.25 spaces per unit

Schools 1 space for every classroom plus 4 additional spaces

Churches, theatres, 1 car space per 10 seats.

Public halls

Hotels, hostels and 1 car space per bedroom

guesthouses

Hotel function rooms 1 space per 10 sq. metres

Public houses, inc. 1 car space for every 5 sq. m of bar and lounge floor area.

hotel bar

Shopping centres, 5 car spaces for every 93 m² of gross floor area.

supermarkets,

department stores

Shops 1 car space per 10sq. metres

Restaurants, cafes 1 car space per 20 m² gross floor area Banks and offices 1 car space per 15m² of gross floor area and

additional space to be determined by the Planning Authority.

Industry 1 car space for every 60m² of gross industrial floor

area and operational space to be determined by the

Planning Authority.

Warehousing 1 car space for every 100m² of gross floor area and

additional parking space to be determined by the Planning Authority for each individual development.

Retail Warehousing 1 car space for every 35 sq. meters of net retail floor space

Golf or Pitch and 4 car spaces per hole.

Putt courses

Golf driving ranges, 1 space per 2m of base line/ per trap

shooting ranges

Sports grounds and 1 car space for every 15m² of floor area and 6 spaces sports clubs for each pitch and additional operational space to be

determined by the Planning Authority.

Hospital 1.50 spaces per bed

Clinics/Medical practices 2 spaces per consulting room

In the case of any use not specified above, the Planning Authority will determine the parking requirements, having regard to the traffic levels likely to be generated as a result of the development.

In implementing the car parking standards, the Council will reserve the right to alter the requirements having regard to each particular development.

4.6 Public Utilities

The Planning Authority will require that all wires and cables for the provision of public utility services shall be ducted underground to preserve the amenity and visual character of an area, and in the interests of public safety.

4.7 Shopfronts and Advertising

The over-riding principle for the design of shopfronts and the design and placement of advertisements and signs should be restraint. Chapter 10 of the County Development Plan lays down specified standards, which will be adhered to in Ballyhale.

4.8 The Likely Significant Effects on the Environment of Implementing the Proposed Ballyhale Local Area Plan

The Planning and Development Act 2000 requires that a Local Area Plan shall include information on the likely significant effects on the environment of implementing the plan.

4.8.1 Description of the Proposed Local Area Plan

The Local Area Plan lands comprise approximately 15 hectares (37 acres) of undeveloped residential development land, and an additional area of land designated for mixed use zoning objectives.

4.8.2 Identification of likely significant effects on the environment

The likely significant effects on the environment of implementing the proposed Ballyhale Local Area Plan are categorised as follows:

- Human beings (includes population, economic and social activity)
- Material assets (includes infrastructure)
- Flora and fauna
- Archaeology and cultural heritage
- Landscape

Information on each likely significant effect together with proposed mitigation measures is outlined below.

4.8.2.1 Human beings

<u>Environmental baseline:</u> The population of Ballyhale ED was recorded as 335 at the 2002 Census. The lands identified for development are all contiguous to the existing built up area of Ballyhale and are within walking distance of the Main Street. There is limited employment associated with the current agricultural use of much of the zoned lands.

Likely significant effects:

- Development of additional residential units
- Population increase

- Greater demand for retailing, services, leisure and community facilities and amenities
- Increased demand for transport and travel

Proposed mitigation measures:

- Objectives to ensure the provision of adequate supporting services, facilities and amenities in association with new residential development.
- Objectives for the provision of an adequate traffic management system to cater for increased traffic.
- Objectives for high quality architectural design, layout and landscape treatment of all buildings and spaces.

4.8.2.2 Material Assets

Traffic:

<u>Environmental baseline:</u> There are a number of roads existing in Ballyhale at present, most significantly the N9.

Likely significant effects:

- The development of additional lands will increase the amount of local traffic

Proposed mitigation measures:

- Provision of an integrated network of walking and cycling routes
- Traffic calming pedestrian crossings, footpath provision

Water Supply:

<u>Environmental baseline:</u> Ballyhale is served by the Bennettsbridge Water supply scheme. This scheme is at capacity.

Likely significant effects:

Increased demand for water supply

Proposed mitigation measures:

- New water sources will be accessed and utilised to serve the area
- New developments will be required to provide a temporary private water supply, which will be maintained indefinitely until the public water supply is upgraded, or will only be permitted subject to adequate capacity in water supply being available

Foul and Surface Water Drainage:

<u>Environmental baseline:</u> The development of additional lands will lead to an increase in the demand for foul water and surface water drainage. Ballyhale is currently served by a secondary sewerage treatment system, which is modular.

Likely significant effects:

Infrastructure will be improved through additional development

Proposed mitigation measures:

Improved foul drainage facilities to cater for new housing developments

4.8.2.3 Flora and fauna

<u>Environmental baseline:</u> Consultants carried out a Flora & fauna study in order to survey and compile an inventory of the flora and fauna of the area.

Likely significant effects:

The principal effect will be the loss of habitat and biodiversity arising from developments on previously agricultural /rural lands.

Proposed mitigation measures:

- Identification of the significant areas of interest for flora and fauna.
- Objectives for the preservation of these areas through the zoning objectives of the plan.
- Much of any new development will occur on lands which are considered less important in terns of flora and fauna diversity.

4.8.2.4 Archaeology and cultural heritage

Environmental baseline:

There are a number of protected structures and sites of archaeology in the village.

<u>Likely significant effects:</u>

- Possible impact on sites of archaeological interest.
- Possible degradation of buildings of architectural interest.

Proposed mitigation measures:

- Policies and objectives to protect the archaeological heritage
- Archaeological assessment prior to the commencement of development, where required.
- The inclusion in the List of protected structures of the buildings of architectural and historic interest

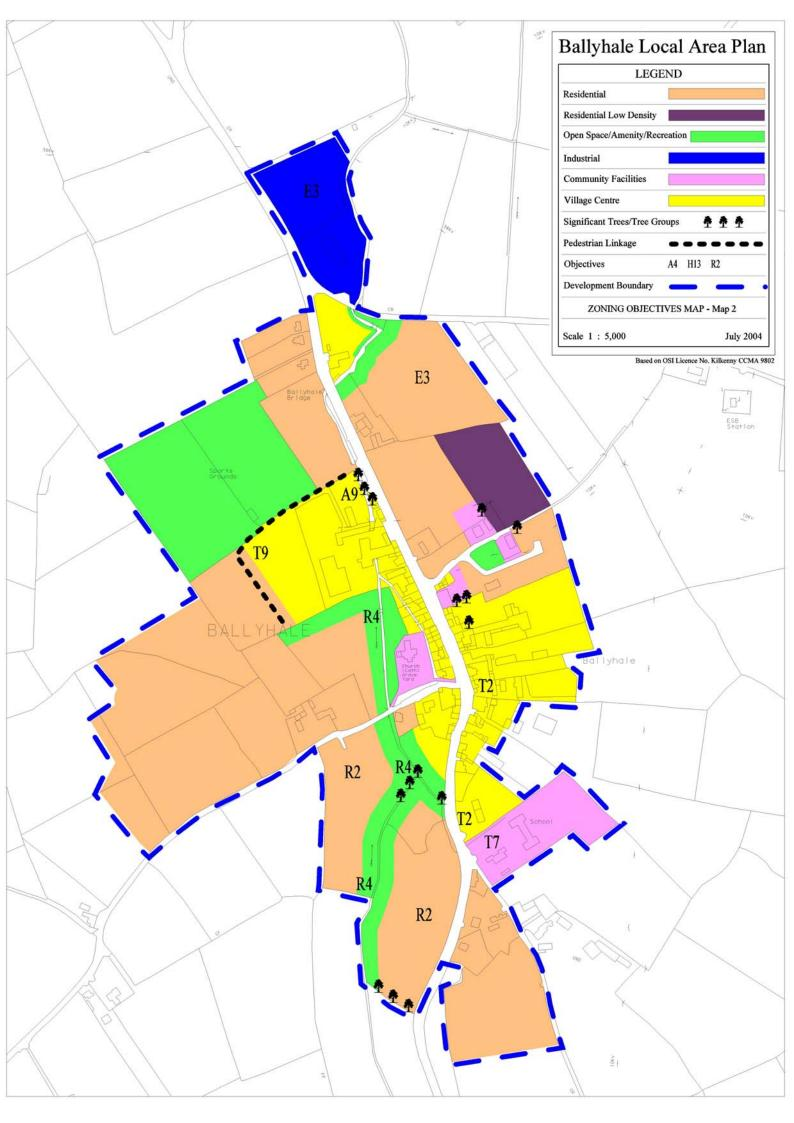
4.8.2.5 Other possible effects

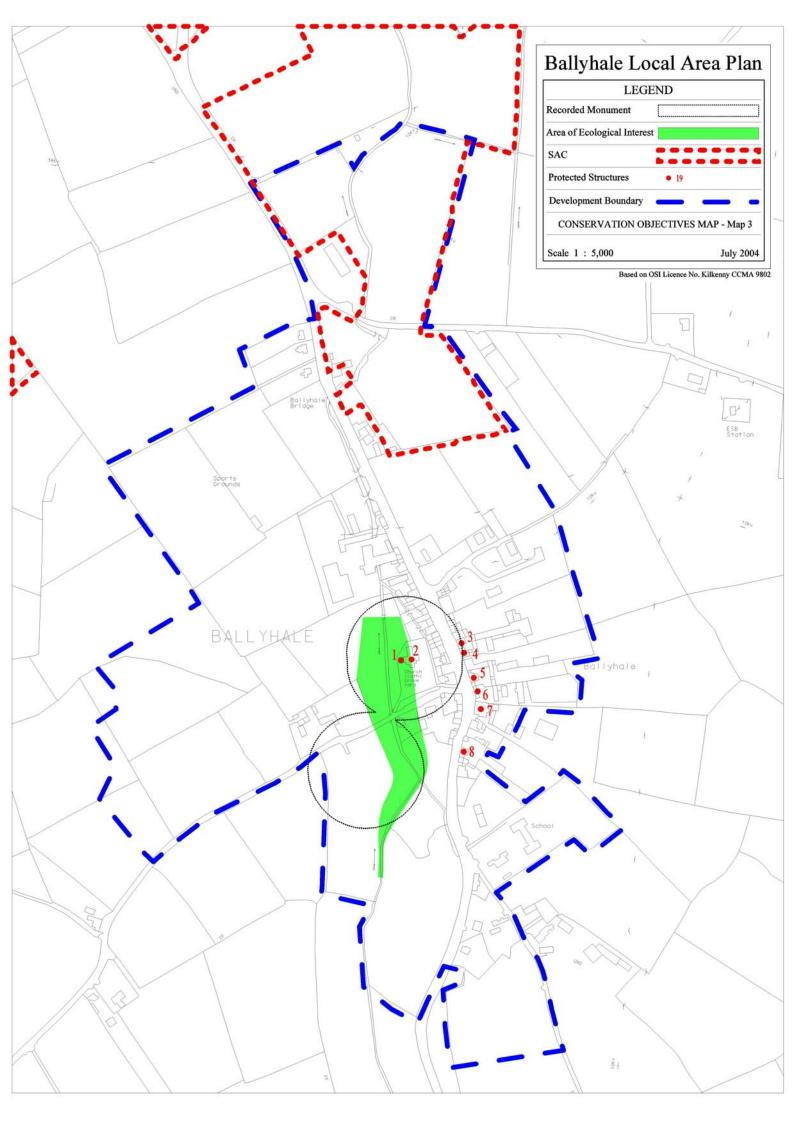
Other possible effects on the environment include those on air, water soils and climate. These are considered to be less significant in the context of the Local Area Plan than those outlined above.

4.8.3 Consideration of Alternatives: Could Development Take Place Elsewhere

The development of Ballyhale will have a significant impact as a result of the change of use of areas from agricultural and fallow use to residential, employment and social uses. It is a policy of the Council to encourage development within such designated towns and villages where the infrastructure and services exist. Development in such settlements constitutes a more efficient use of existing resources.

The development of land locally must however be seen in the context of providing for local development demands, and ensuring that realistic alternatives exist to the development of one off houses in the country side. The development of lands locally and in a centralised location is more sustainable type of development than the development of many individual houses in an uncoordinated manner.





APPENDIX 1-PROTECTED STRUCTURES

Existing Protected Structures in Ballyhale

Protected Structure	Description	Location	Map Ref. No.	RPS No.
Medieval Tower	T-plan. Walls are coursed rubble stone with simple crenallations. Windows are tiny and pointed.	West of Main street	1	C1
Catholic Church	Early C19th. Cruciform-plan, barn church with pebble dashed walls. Pointed windows with Y mullions.	West of Main street	2	C2
Houses	Good continuous row of 7, 2st houses	East side of street	3,4,5, 6,7,8	C3
Walsh's Bar	Four bay, two storey house with a rectangular plan and single bay properties added in on either side. Roof is single span pitched roof with natural slates. Rendering has been stripped off leaving coursed-rubble exposed. Small, sash windows with single panes in each sash.	East side of street	5	C4

APPENDIX 2-ECOLOGICAL SURVEY

Ecological Survey of the Area to be Included in the Ballyhale Local Area Plan

Prepared for

Kilkenny County Council

By:

CAAS (Environmental Services) Ltd.
6, Merrion Square,
Dublin 2
Tel. (01) 6618136 / 6621182
Fax. (01) 6769502

2003

1 Introduction

CAAS (Environmental Services) Ltd. have been commissioned by Kilkenny County Council to undertake a number of ecology studies for specific areas within the County, namely:

Ballyhale / Knocktopher; Ballyragget; The Grove, Graiguenamanagh; Urlingford.

These reports have been prepared as base studies to inform the preparation of Local Area Plans in these areas. Based on fieldwork undertaken in July 2003 and previous knowledge of the areas concerned, they describe habitats within the environs of each of the villages and assess their ecological importance. All investigations were carried out after the breeding season for birds but at a time when most plants are recognizable. This report therefore outlines the ecological importance or interest of each area and, where appropriate, make comments on the existing or future land-use zoning of those lands.

2 Description of the Area

Knocktopher and Ballyhale create linear settlements along the Kilkenny-Waterford road, north-west and south-east of the Little Arrigle River. They lie on flat land for the most part but on the geological divide between the limestone of north Kilkenny and the sandstone of the south. Bedrock appears south-east of Ballyhale and rises into low hills crossed by the railway line.

The greater part of the land is intensively farmed with tillage and grass depending on soil drainage. The presence of large trees is notable in hedgerows and around the older houses though a considerable amount of woodland has been felled since the O.S. survey (of 1920). Examples are the small roadside plot in Bowersacre and the larger stand west of Knocktopher Abbey. Today the remaining items of ecological interest generally occur along the waterways, in small field corners or in some cases associated with the older buildings. Most of the river floodplains (see maps) are included in the candidate SAC - River Barrow and River Nore (Code No. 2152) as nursery streams for their fish populations.

3 Specific Areas of Interest

(see Map attached)

3.1 Knocktopher Church (Church of Ireland)

This disused church at the northern entrance to the town contains a large bat roost including long-eared and pipistrelles (P.Comerford, NPWS). Although isolated without nearby trees, there are comparatively large numbers - which would probably be increased further by additional planting in the vicinity.

3.2 Whitescastle Lower

The northern branch of the Little Arrigle retains some interesting habitat below Knocktopher, particularly on its northern side. Parts of the area have been raised by filling but in between there are belts of willows and alder growing above such plants as wild angelica Angelica sylvestris, bindweed Calystegia sepium and marsh woundwort Stachys palustris.

Two adjacent fields support unusually well developed wet grassland with a flora of considerable interest. Both of these were probably cut for hay in the past and one continues to be grazed. The vegetation is typical of the habitat with a dominance of large species such as sedges (*Carex riparia*, *C.cf acutiformis*, *C.disticha* and *C.hirta*), meadowsweet *Filipendula ulmaria* and reed grass *Phalaris arundinacea*. In addition there is:

Potentilla anserina silverweed Anthoxanthum odoratum sweet vernal grass greater birdsfoot trefoil Lotus pedunculatus Leontodon autumnalis autumn hawkbit Pulicaria dysenterica fleabane Festuca arundinacea tall fescue Valeriana officinalis marsh valerian *Iris pseudacorus* yellow flag

The eastern field retains large sedges at its upper edge and they would spread through the rest if there was a reduction in grazing levels.

Associated wildlife includes pheasant, redpoll, long-tailed tit and in summer willow and possibly, sedge warbler. The trees are also likely to be used by feeding bats, which have relatively good flyways along the length of the valley.

3.3 Knocktopher Abbey

Estate planting around the Abbey has been much thinned in comparison with the old 6" map but sufficient trees survive near the entrance to create excellent bat habitat and a striking visual amenity. Tall conifers (redwoods, Douglas fir) and broad-leaved trees (oak, ash, sycamore, horse chestnut and beech) grow amongst grass and gardens and form the habitat for a number of associated birds, for example spotted flycatcher, chiffchaff, stock dove, coal tit, treecreeper and, in winter siskin. The conditions suit long-eared bats in particular but pipistrelles are also very likely to occur. The adjacent hotel may provide space for some breeding roosts while the tower of the monastery on the eastern side is a potential hibernation site.

A number of trees are dying or dead (especially a large pine) and it is essential to stimulate some replanting.

3.4 Little Arrigle Valley

The section included in the study area is much overgrown by willows, some of which were planted for harvesting. The willows *Salix cinerea*, *S.fragilis* and *S.viminalis* are frequent, occurring with elm *Ulmus procera*, oak and ash. The understorey includes hazel, blackthorn *Prunus spinosa*, field rose *Rosa arvensis*, bramble *Rubus fruticosus*, dewberry *R.caesius* and the introduced plants privet *Ligustrum vulgare* and red currant *Ribes rubrum*.

The ground surface is a mixture of open grassy places, shaded seasonal pools and small river channels. Plant species seen here include:

Carex remotadistant sedgeRanunculus ficariacelandineChrysosplenium oppositifoliumgolden saxifrage

Primula vulgaris primrose
Filipendula ulmaria meadowsweet
Angelica sylvestris wild angelica
Anthriscus sylvestris cow parsley
Phyllitis scolopendrium hartstongue

Oenanthe crocata hemlock water dropwort

Ranunculus penicillatuswater crowfootApium nodiflorumfool's watercressBerula erectawater parsnip

Above the bridge there are traces of a former quarry on the eastern side and here hazel, bluebell *Hyacinthoides non-scriptus*, violet *Viola riviniana*, wood avens *Geum urbanum*, false brome *Brachypodium sylvaticum* and great brome *Bromopsis ramosa* grow with much elder *Sambucus nigra*. Corn mint *Mentha arvensis* grows in an adjacent hedge: it is a declining species generally (Preston *et al.* 2002).

shield fern

The habitat seems ideal for blackcap, dunnock, blackbird and song thrush and could support some woodcock in winter.

3.5 Ballyhale Stream

Polystichum setiferum

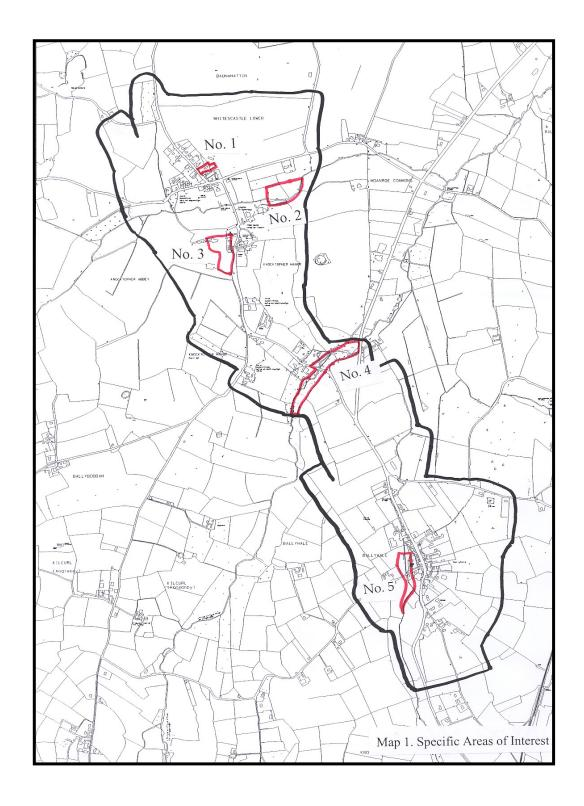
A small stream flows north through Ballyhale behind the church to join the Little Arrigle at an old corn mill. The latter part of its course, east of the main road, is included in the designated area but the more southerly part is outside it. Though small, it is of ecological interest for its good quality and associated fauna. Being undrained it also flows at or near field level which is unusual and attractive in itself. The frequent plants are water dropwort *Oenanthe crocata*, brooklime *Veronica beccabunga*, watercress *Nasturtium officinale* and water crowfoot *Ranunculus penicillatus* and there are grey wagtails and kingfishers also.

The juxtaposition of tall lime and other trees, the stream and Ballyhale Castle, now a bell tower for the church, produces good bat habitat and this fauna should be investigated if any changes are planned for the area.

4 Conclusion

The area around Knocktopher Church and Abbey is an important area for bats with large numbers present, additional planting to compensate for dead trees would protect and further increase numbers. The habitat around Whitecastle Lower contains habitats of considerable ecological interest supporting a significant diversity of wildlife. A reduction in grazing levels would improve the ecological characteristics of this area. The trees, stream and buildings around Ballyhale Castle produces good bat habitat and this fauna should be investigated if any changes are planned around this area.

Map Areas of Interest in Knocktopher and Ballyhale



SITE SYNOPSIS

SITE NAME: RIVER BARROW AND RIVER NORE

SITE CODE: 002162

This site consists of the freshwater stretches of the Barrow/Nore River catchments as far upstream as the Slieve Bloom Mountains and it also includes the tidal elements and estuary as far downstream as Creadun Head in Waterford. The site passes through eight counties – Offaly, Kildare, Laois, Carlow, Kilkenny, Tipperary, Wexford and Waterford. Major towns along the edge of the site include Mountmellick, Portarlington, Monasterevin, Stradbally, Athy, Carlow, Leighlinbridge, Graiguenamanagh, New Ross, Inistioge, Thomastown, Callan, Bennettsbridge, Kilkenny and Durrow. The larger of the many tributaries include the Lerr, Fushoge, Mountain, Aughavaud, Owenass, Boherbaun and Stradbally Rivers of the Barrow and the Delour, Dinin, Erkina, Owveg, Munster, Arrigle and King's Rivers on the Nore. Both rivers rise in the Old Red Sandstone of the Slieve Bloom Mountains before passing through a band of Carboniferous shales and sandstones. The Nore, for a large part of its course, traverses limestone plains and then Old Red Sandstone for a short stretch below Thomastown. Before joining the Barrow it runs over intrusive rocks poor in silica. The upper reaches of the Barrow also runs through limestone. The middle reaches and many of the eastern tributaries, sourced in the Blackstairs Mountains, run through Leinster Granite. The southern end, like the Nore runs over intrusive rocks poor in silica. Waterford Harbour is a deep valley excavated by glacial floodwaters when the sea level was lower than today. The coast shelves quite rapidly along much of the shore.

The site is a candidate SAC selected for alluvial wet woodlands and petrifying springs, priority habitats on Annex I of the E.U. Habitats Directive. The site is also selected as a candidate SAC for old oak woodlands, floating river vegetation, estuary, tidal mudflats, *Salicornia* mudflats, Atlantic salt meadows, Mediterranean salt meadows, dry heath and eutrophic tall herbs, all habitats listed on Annex I of the E.U. Habitats Directive. The site is also selected for the following species listed on Annex II of the same directive - Sea Lamprey, River Lamprey, Brook Lamprey, Freshwater Pearl Mussel, Nore Freshwater Pearl Mussel, Crayfish, Twaite Shad, Atlantic Salmon, Otter, *Vertigo moulinsiana* and the plant Killarney Fern.

Good examples of Alluvial Forest are seen at Rathsnagadan, Murphy's of the River, in Abbeyleix estate and along other shorter stretches of both the tidal and freshwater elements of the site. Typical species seen include Almond Willow (Salix triandra), White Willow (S. alba), Grey Willow (S. cinerea), Crack Willow (S. fragilis), Osier (S. viminalis), with Iris (Iris pseudacorus), Hemlock Water-dropwort (Oenanthe crocata), Angelica (Angelica sylvestris), Thin-spiked Wood-sedge (Carex strigosa), Pendulous Sedge (C. pendula), Meadowsweet (Filipendula ulmaria), Valerian (Valeriana officinalis) and the Red Data Book species Nettle-leaved Bellflower (Campanula trachelium). Three rare invertebrates have been recorded in this habitat at Murphy's of

the River. These are: *Neoascia obliqua* (Diptera: Syrphidae), *Tetanocera freyi* (Diptera: Sciomyzidae) and *Dictya umbrarum* (Diptera: Sciomyzidae).

A good example of petrifying springs with tufa formations occurs at Dysart Wood along the Nore. This is a rare habitat in Ireland and one listed with priority status on Annex I of the EU Habitats Directive. These hard water springs are characterised by lime encrustations, often associated with small waterfalls. A rich bryophyte flora is typical of the habitat and two diagnostic species, *Cratoneuron commutatum* var. *commutatum* and *Eucladium verticillatum*, have been recorded.

The best examples of old Oak woodlands are seen in the ancient Park Hill woodland in the estate at Abbeyleix; at Kyleadohir, on the Delour, Forest Wood House, Kylecorragh and Brownstown Woods on the Nore; and at Cloghristic Wood, Drummond Wood and Borris Demesne on the Barrow, though other patches occur throughout the site. Abbeyleix Woods is a large tract of mixed deciduous woodland which is one of the only remaining true ancient woodlands in Ireland. Historical records show that Park Hill has been continuously wooded since the sixteenth century and has the most complete written record of any woodland in the country. It supports a variety of woodland habitats and an exceptional diversity of species including 22 native trees, 44 bryophytes and 92 lichens. It also contains eight indicator species of ancient woodlands. Park Hill is also the site of two rare plants, Nettle-leaved Bellflower and the moss *Leucodon sciuroides*. It has a typical bird fauna including Jay, Long-eared Owl and Raven. A rare invertebrate, *Mitostoma chrysomelas*, occurs in Abbeyleix and only two other sites in the country. Two flies *Chrysogaster virescens* and *Hybomitra muhlfeldi* also occur. The rare Myxomycete fungus, *Licea minima* has been recorded from woodland at Abbeyleix.

Oak woodland covers parts of the valley side south of Woodstock and is well developed at Brownsford where the Nore takes several sharp bends. The steep valley side is covered by Oak (*Quercus* spp.), Holly (*Ilex aquifolium*), Hazel (*Corylus avellana*) and Birch (*Betula pubescens*) with some Beech (*Fagus sylvatica*) and Ash (*Fraxinus excelsior*). All the trees are regenerating through a cover of Bramble (*Rubus fruticosus* agg.), Foxglove (*Digitalis purpurea*) Wood Rush (*Luzula sylvatica*) and Broad Bucklerfern (*Dryopteris dilatata*).

On the steeply sloping banks of the River Nore about 5 km west of New Ross, in County Kilkenny, Kylecorragh Woods form a prominent feature in the landscape. This is an excellent example of a relatively undisturbed, relict Oak woodland with a very good tree canopy. The wood is quite damp and there is a rich and varied ground flora. At Brownstown a small, mature Oak-dominant woodland occurs on a steep slope. There is younger woodland to the north and east of it. Regeneration throughout is evident. The understorey is similar to the woods at Brownsford. The ground flora of this woodland is developed on acidic, brown earth type soil and comprises a thick carpet of Bilberry (*Vaccinium myrtillus*), Heather (*Calluna vulgaris*), Hard Fern (*Blechnum spicant*), Cowwheat (*Melampyrum* spp.) and Bracken (*Pteridium aquilinum*).

Borris Demesne contains a very good example of a semi-natural broad-leaved woodland in very good condition. There is quite a high degree of natural re-generation of Oak and Ash through the woodland. At the northern end of the estate Oak species predominate. Drummond Wood, also on the Barrow, consists of three blocks of deciduous woods situated on steep slopes above the river. The deciduous trees are mostly Oak species. The woods have a well established understorey of Holly (*Ilex aquifolium*), and the herb layer is varied, with Brambles abundant. Whitebeam (*Sorbus devoniensis*) has also been recorded.

Eutrophic tall herb vegetation occurs in association with the various areas of alluvial forest and elsewhere where the flood-plain of the river is intact. Characteristic species of the habitat include Meadowsweet (*Filipendula ulmaria*), Purple Loosestrife (*Lythrum salicaria*), Marsh Ragwort (*Senecio aquaticus*), Ground Ivy (*Glechoma hederacea*) and Hedge Bindweed (*Calystegia sepium*). Indian Balsam (*Impatiens glandulifera*), an introduced and invasive species, is abundant in places.

Floating River Vegetation is well represented in the Barrow and in the many tributaries of the site. In the Barrow the species found include Water Starworts (*Callitriche* spp.), Canadian Pondweed (*Elodea canadensis*), Bulbous Rush (*Juncus bulbosus*), Milfoil (*Myriophyllum* spp.), *Potamogeton* x nitens, Broad-leaved Pondweed (*P. natans*), Fennel Pondweed (*P. pectinatus*), Perfoliated Pondweed (*P. perfoliatus*) and Crowfoots (*Ranunculus* spp.). The water quality of the Barrow has improved since the vegetation survey was carried out (EPA, 1996).

Dry Heath at the site occurs in pockets along the steep valley sides of the rivers especially in the Barrow Valley and along the Barrow tributaries where they occur in the foothills of the Blackstairs Mountains. The dry heath vegetation along the slopes of the river bank consists of Bracken (Pteridium aquilinum) and Gorse (Ulex europaeus) species with patches of acidic grassland vegetation. Additional typical species include Heath Bedstraw (Galium saxatile), Foxglove (Digitalis purpurea), Common Sorrel (Rumex acetosa) and Bent Grass (Agrostis stolonifera). On the steep slopes above New Ross the Red Data Book species Greater Broomrape (Orobanche rapum-genistae) has been recorded. Where rocky outcrops are shown on the maps Bilberry (*Vaccinium myrtillus*) and Wood Rush (Luzula sylvatica) are present. At Ballyhack a small area of dry heath is interspersed with patches of lowland dry grassland. These support a number of Clover species including the legally protected Clustered Clover (Trifolium glomeratum) - a species known from only one other site in Ireland. This grassland community is especially well developed on the west side of the mud-capped walls by the road. On the east of the cliffs a group of rock-dwelling species occur, i.e. English Stonecrop (Sedum anglicum), Sheep's-bit (Jasione montana) and Wild Madder (Rubia peregrina). These rocks also support good lichen and moss assemblages with Ramalina subfarinacea and Hedwigia ciliata.

Dry Heath at the site generally grades into wet woodland or wet swamp vegetation lower down the slopes on the river bank. Close to the Blackstairs Mountains, in the foothills associated with the Aughnabrisky, Aughavaud and Mountain Rivers there are small patches of wet heath dominated by Purple Moor-grass (*Molinia caerulea*) with Heather (*Calluna vulgaris*), Tormentil (*Potentilla erecta*), Carnation Sedge (*Carex panicea*) and Bell Heather (*Erica cinerea*).

Saltmeadows occur at the southern section of the site in old meadows where the embankment has been breached, along the tidal stretches of in-flowing rivers below Stokestown House, in a narrow band on the channel side of Common Reed (*Phragmites*) beds and in narrow fragmented strips along the open shoreline. In the larger areas of salt meadow, notably at Carrickcloney, Ballinlaw Ferry and Rochestown on the west bank; Fisherstown, Alderton and Great Island to Dunbrody on the east bank, the Atlantic and Mediterranean sub types are generally intermixed. At the upper edge of the salt meadow in the narrow ecotonal areas bordering the grasslands where there is significant percolation of salt water, the legally protected species Borrer's Saltmarsh-grass (Puccinellia fasciculata) and Meadow Barley (Hordeum secalinum) (Flora Protection Order, 1987) are found. The very rare Divided Sedge (Carex divisa) is also found. Sea Rush (Juncus maritimus) is also present. Other plants recorded and associated with salt meadows include Sea Aster (Aster tripolium), Sea Thrift (Armeria maritima), Sea Couch (Elymus pycnanthus), Spear-leaved Orache (Atriplex prostrata), Lesser Sea-spurrey (Spergularia marina), Sea Arrowgrass (Triglochin maritima) and Sea Plantain (Plantago maritima).

Salicornia and other annuals colonising mud and sand are found in the creeks of the saltmarshes and at the seaward edges of them. The habitat also occurs in small amounts on some stretches of the shore free of stones.

The estuary and the other Habitats Directive Annex I habitats within it form a large component of the site. Extensive areas of intertidal flats, comprised of substrates ranging from fine, silty mud to coarse sand with pebbles/stones are present. Good quality intertidal sand and mudflats have developed on a linear shelf on the western side of Waterford Harbour, extending for over 6 km from north to south between Passage East and Creadaun Head, and in places are over 1 km wide. The sediments are mostly firm sands, though grade into muddy sands towards the upper shore. They have a typical macro-invertebrate fauna, characterised by polychaetes and bivalves. Common species include *Arenicola marina*, *Nephtys hombergii*, *Scoloplos armiger*, *Lanice conchilega* and *Cerastoderma edule*.

The western shore of the harbour is generally stony and backed by low cliffs of glacial drift. At Woodstown there is a sandy beach, now much influenced by recreation pressure and erosion. Behind it a lagoonal marsh has been impounded which runs westwards from Gaultiere Lodge along the course of a slow stream. An extensive reedbed occurs here. At the edges is a tall fen dominated by sedges (*Carex* spp.), Meadowsweet, Willowherb (*Epilobium* spp.) and rushes (*Juncus* spp.). Wet woodland also occurs. This area supports populations of typical waterbirds including Mallard, Snipe, Sedge Warbler and Water Rail.

The dunes which fringe the strand at Duncannon are dominated by Marram grass (Ammophila arenaria) towards the sea. Other species present include Wild Sage (Salvia verbenaca), a rare Red Data Book species. The rocks around Duncannon ford have a rich flora of seaweeds typical of a moderately exposed shore and the cliffs themselves support a number of coastal species on ledges, including Thrift (Armeria maritima), Rock Samphire (Crithmum maritimum) and Buck's-horn Plantain (Plantago coronopus).

Other habitats which occur throughout the site include wet grassland, marsh, reed swamp, improved grassland, arable land, quarries, coniferous plantations, deciduous woodland, scrub and ponds.

Seventeen Red Data Book plant species have been recorded within the site, most in the recent past. These are Killarney Fern (Trichomanes speciosum), Divided Sedge (Carex divisa), Clustered Clover (Trifolium glomeratum), Basil Thyme (Acinos arvensis), Hemp nettle (Galeopsis angustifolia), Borrer's Saltmarsh Grass (Puccinellia fasiculata), Meadow Barley (Hordeum secalinum), Opposite-leaved Pondweed (Groenlandia densa), Autumn Crocus (Colchicum autumnale), Wild Sage (Salvia verbenaca), Nettle-leaved Bellflower (Campanula trachelium), Saw-wort (Serratula tinctoria), Bird Cherry (Prunus padus), Blue Fleabane (Erigeron acer), Fly Orchid (Ophrys insectifera), Broomrape (Orobanche hederae) and Greater Broomrape (Orobanche rapum-genistae). Of these the first nine are protected under the Flora Protection Order 1999. Divided Sedge (Carex divisa) was thought to be extinct but has been found in a few locations in the site since 1990. In addition plants which do not have a very wide distribution in the country are found in the site including Thin-spiked Wood-sedge (Carex strigosa), Field Garlic (Allium oleraceum) and Summer Snowflake (Leucojum aestivum). Six rare lichens, indicators of ancient woodland, are found including Lobaria laetevirens and L. pulmonaria. The rare moss Leucodon sciuroides also occurs.

The site is very important for the presence of a number of EU Habitats Directive Annex II animal species including Freshwater Pearl Mussel (Margaritifera margaritifera and M. m. durrovensis), Freshwater Crayfish (Austropotamobius pallipes), Salmon (Salmo salar), Twaite Shad (Alosa fallax fallax), three Lamprey species - Sea (Petromyzon marinus), Brook (Lampetra planeri) and River (Lampetra fluviatilis), the marsh snail Vertigo moulinsiana and Otter (Lutra lutra). This is the only site in the world for the hard water form of the Pearl Mussel M. m. durrovensis and one of only a handful of spawning grounds in the country for Twaite Shad. The freshwater stretches of the River Nore main channel is a designated salmonid river. The Barrow/Nore is mainly a grilse fishery though spring salmon fishing is good in the vicinity of Thomastown and Inistioge on the Nore. The upper stretches of the Barrow and Nore, particularly the Owenass River, are very important for spawning.

The site supports many other important animal species. Those which are listed in the Irish Red Data Book include Daubenton's Bat (Myotis daubentoni), Badger (Meles meles), Irish Hare (Lepus timidus hibernicus) and Frog (Rana temporaria). The rare Red Data Book fish species Smelt (Osmerus eperlanus) occurs in estuarine stretches of the

site. In addition to the Freshwater Pearl Mussel, the site also supports two other freshwater Mussel species, *Anodonta anatina* and *A. cygnea*.

The site is of ornithological importance for a number of E.U. Birds Directive Annex I species including Greenland White-fronted Goose, Whooper Swan, Bewick's Swan, Bartailed Godwit, Peregrine and Kingfisher. Nationally important numbers of Golden Plover and Bartailed Godwit are found during the winter. Wintering flocks of migratory birds are seen in Shanahoe Marsh and the Curragh and Goul Marsh, both in Co. Laois and also along the Barrow Estuary in Waterford Harbour. There is also an extensive autumnal roosting site in the reedbeds of the Barrow Estuary used by Swallows before they leave the country.

Landuse at the site consists mainly of agricultural activities – many intensive, principally grazing and silage production. Slurry is spread over much of this area. Arable crops are also grown. The spreading of slurry and fertiliser poses a threat to the water quality of the salmonid river and to the populations of Habitats Directive Annex II animal species within the site. Many of the woodlands along the rivers belong to old estates and support many non-native species. Little active woodland management occurs. Fishing is a main tourist attraction along stretches of the main rivers and their tributaries and there are a number of Angler Associations, some with a number of beats. Fishing stands and styles have been erected in places. Both commercial and leisure fishing takes place on the rivers. There is net fishing in the estuary and a mussel bed also. Other recreational activities such as boating, golfing and walking, particularly along the Barrow towpath are also popular. There is a golf course on the banks of the Nore at Mount Juliet and GAA pitches on the banks at Inistioge and Thomastown. There are active and disused sand and gravel pits throughout the site. Several industrial developments, which discharge into the river, border the site. New Ross is an important shipping port. Shipping to and from Waterford and Belview ports also passes through the estuary.

The main threats to the site and current damaging activities include high inputs of nutrients into the river system from agricultural run-off and several sewage plants, overgrazing within the woodland areas, and invasion by non-native species, for example Cherry Laurel and Rhododendron (*Rhododendron ponticum*). The water quality of the site remains vulnerable. Good quality water is necessary to maintain the populations of the Annex II animal species listed above. Good quality is dependent on controlling fertilisation of the grasslands, particularly along the Nore. It also requires that sewage be properly treated before discharge. Drainage activities in the catchment can lead to flash floods which can damage the many Annex II species present. Capital and maintenance dredging within the lower reaches of the system pose a threat to migrating fish species such as lamprey and shad. Land reclamation also poses a threat to the salt meadows and the populations of legally protected species therein.

Overall, the site is of considerable conservation significance for the occurrence of good examples of habitats and of populations of plant and animal species that are listed on Annexes I and II of the E.U. Habitats Directive respectively. Furthermore it is of high conservation value for the populations of bird species that use it. The occurrence of

several Red Data Book plant species including three rare plants in the salt meadows and the population of the hard water form of the Pearl Mussel which is limited to a 10 km stretch of the Nore, add further interest to this site.

16.1.03

APPENDIX 3-LIST OF NATIVE TREES AND SHRUBS

Choosing the right species of tree and shrub is very important in urban areas where there are restrictions on space. Where possible, always use native species. Below is a list of the trees and shrubs native to Ireland, and advice on the locations to which they are suited.

Common name	Latin name	Height (max)	able for public open spaces	Suitable for streets and confined spaces	Suitable for tubs, containers, raised beds etc.	Guide to planting: see key below
Alder	Alnus glutinosa	22m	Yes	No	Yes	ADPS
Alder buckthorn	Frangula alnus	6m	Yes	No	Yes	D
Arbutus (strawberry tree)	Arbutus unedo	8m	Yes	No	Yes	Not frost hardy
Ash	Fraxinus excelsior	28m	Yes	No	No	ADIPS
Aspen	Populus tremula	24m	Yes	No	No	DPSV Not close to buildings or any services
Bird cherry	Prunus padus	14m	Yes	Yes	Yes	P
Bramble	Rubus fructicosus	2m	No	No	No	C/H note: tends to be invasive
Broom	Cytisus scoparius	2m	Yes	No	Yes	*
Burnet rose	Rosa pimpinellifolia	2m	Yes	No	Yes, but vigorous	С/Н
Common (or European) gorse	Ulex europeaus	2.5m	Yes	No	In a rural setting	HV
Crab apple	Malus sylvestris	6m	Yes	No	No	AHIP
Dog rose	Rosa canina	2m	Yes	No	Yes. Vigorous	С/Н
Downy birch	Betual pubescens	18m	Yes	Yes	Yes	ADIP
Elder	Sambucus nigra	6m	In hedge	No	No	V
Guelder rose	Viburnum opulus	4.5m	Yes	No	No	DH
Hawthorn	Crataegus monogyna	9m	Yes	Yes	Yes	AHIPS

Common name	Latin name	Height (max)	Suit- able for public open spaces	Suitable for streets and confined spaces	Suitable for tubs, containers, raised beds etc.	Guide to planting: see key below
Hazel	Corylus avellana	6m	Yes	No	No	AHS
Holly	Ilex aquifolium	15m	Yes	Yes	Yes	AHPS
Honeysuckle	Lonicera periclymenum	climb er	Yes	On walls	No	С
Ivy	Hedera helix	climb er	Yes	Yes	Yes	С
Juniper	Juniperus communis	6m	Yes	No	No	S
Pedunculate oak	Quercus robur	30m	Yes	No	No	AI only suitable for large spaces
Privet	Ligustrum vulgare	3m	Yes	Yes	Yes	No
Purging buckthorn	Rhamnus cathartica	4.5m	No	No	No	AHPV
Rowan or mountain ash	Sorbus aucuparia	9m	Yes	Yes	Yes	ADHIP
Scots pine	Pinus sylvestris	24m	Yes	No	No	AI
Sessile oak	Quercus petraea	30m	Yes	No	No	AI only suitable for large spaces
Silver birch	Betula pendula	18m	Yes	Yes	Yes	ADIP
Sloe, blackthorn	Prunus spinosa	3m	Yes	No	No	AHPV
Spindle	Euonymous europaeus	7.5m	Yes	No	No	Н
Western (or mountain) gorse	Ulex gallii	1.5m	Yes	No	Yes	*
Whitebeam spp.	Sorbus aria/ S. anglica/S. devoniensis /S.hibernica/S. latifolia/S. rupicola	12m	Yes	Yes	Yes	IPS
Wild cherry	Prunus avium	15m	Yes	Yes	Yes	AHI
Willow spp.	Salix spp.	6m	Some	No	No	V Not suitable near buildings or services
Wych elm	Ulmus glabr	30m	Yes		No	PS
Yew	Taxus baccata	14m	Yes	No	Yes	AIPS

- A Grows in a wide variety of soils
- C Climber
- H Suitable for hedging
- I Suitable as an individual tree
- D Tolerates or prefers damp conditions
- P Tolerates smoke or pollution
- S Tolerates shade
- V Invasive
- * Tolerates dry conditions

Appendix 4 - Urban Design Study

and

Urban Design Guidelines for Future Development

Prepared for Kilkenny County Council

Ву

National Building Agency 'Hatherton' Richmond Avenue South Milltown Dublin 6 Tel. 01 497 9654 Fax. 01 497 2540 Web. www.nba.ie E-mail. info@nba.ie

ZOILLY CTIVE

March 2004

Urban Design Study for Ballyhale

Character of the Landscape Setting

Ballyhale is situated in an undulating agricultural landscape that gradually rises to the south, east and west. Relatively small field patterns and dense hedgerows tend to typify the surrounding landscape. A tributary of the Little Arrigal River runs along the back of the village, roughly parallel to the N9, which forms the main street in the village. A narrow country lane which leads to the townlands of Coolmore and Ballybray runs west from the centre of the village and crosses this stream, giving attractive views of the watercourse and fine mature trees in its vicinity.

Pattern and Shape of the Settlement

Ballyhale is a small village primarily focused on one street, creating in a linear pattern that extends approximately 500 metres in length. This linear pattern, however, takes the form of a meandering, sinuous road alignment, which adds interest to its streetscape. A short cul-de-sac runs eastwards off Main street; the above mentioned country lane runs west of the street, while at the south end of the village a second boreen runs southeast off the N9. Overall, however, there is little development on these side streets, and its linear pattern predominates.

The plots front onto the street, with agricultural lands to their rear. Plots on the west side of the street tend to be short and consistently narrower than those on the east side, where the plots run deeper and give way to a much greater mix of out buildings.

Buildings and Spaces in the Village

The sinuous and meandering nature of the street adds great interest to the streetscape in Ballyhale. The relatively few bungalows and ribbon development on the edges, also gives a certain compactness to the settlement. Furthermore, the continuity of the building line and the relatively few infill sites along the street also enhance the streetscape composition and the sense of enclosure.

The road width varies along the streets' length and therefore the building line and the carriageway of the road don't always match up (the distance between opposing buildings frequently being much greater than the actual carriageway), giving a subtle interest to the overall streetscape particularly on street bends, which is not instantly recognised. In general, the street is reasonably wide, allowing cars on the east side of the street to be parked perpendicular to the road. A redesign of the street, with new kerbing, stone setts and/or alternative paving materials could give greater definition to the streetscape, including designated spaces for car parking, tree planting, seating and footpath.

The deeper plots on the east side of the street give way to a



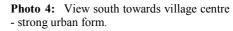
Photo 1: Landscape Context: Glimpse view of village from west side of stream.



Photo 2: Strong curvilinear form near the centre of the village. Here the street broadens, permitting space for on-street car parking.



Photo 3: The Church - the village's most significant landmark building.





series of small agricultural courtyards. The arrangement can be attractive and possibly provides a template for their future redevelopment, particularly where the outbuildings could be rehabilitated and re-used.

The general composition and form of buildings is consistent with other towns and villages in the area. Most buildings within the centre of the village are two storey in height (though actual heights can vary considerably within this range); with the number of bays ranging from 2 to 5; and roofs presenting a traditional pitch made of slate. All buildings in the village are rendered (the notable exception being the Church tower and one of the public houses which has been stripped of its plaster/dashing) and most of these have a painted finish. Most of the buildings have a simple, traditional finish and do not tend to be decorated or detailed to any great degree, though a few of the buildings present decorative quoins and pseudo hood mouldings over windows, and at least one has polychromatic brick work on chimneys. Red brick is commonly used in chimneys and a few buildings have red ridge tiles.

Area of Notable Character

One of the most distinctive areas of Ballyhale is in the vicinity of the Church. Though the building is set in an area that could be considered a backland area - to the rear of the buildings on the Main Street - and is also set-back some distance from the side road on which it is located, it's height gives it a certain prominence in the village.

In addition to the distinctive square shaped tower, constructed of stone, the site of the Church is bound to the east, west and south by small streams and stone walls, which give it its distinctive character.



Photo 5: Example of traditional agricultural farmyard to be found on the Main Street



Photo 6: East side of Main Street - opportunities for redevelopment and the creation of more active uses along the street front.





Photo 9: A uniform and consistent approach for the integration of the stream into future development layouts will be encouraged.





Photo 8: Attractive setting for a village park.

The Nature of Open Spaces

Pairc an Seamrog, the local GAA grounds, is the most significant area of open space in the village. Any additional areas of open space remain incidental to the adjoining residences, i.e., adjoining the cul-de-sac and in the vicinity of Ballyhale bridge.

The stream that runs to the back of the Church and graveyard is an attractive feature that merits consideration for inclusion into any future open space strategy of the village. Opportunities exist, along its length to enhance the interface between development and the stream in a manner similar to the recently developed houses in the vicinity of Ballyhale Bridge (Hazelbrook Development). This will assist in benefiting local wildlife, of which kingfisher and heron have been noted.

Roads and Traffic

The Main Street also doubles as the busy N9, where a continuous flow of heavy traffic passes through on route from Dublin and Kilkenny to Waterford and back. Speeding traffic and heavy flows, not only cause concern for pedestrian safety, but also seriously detract from the amenity and character of the village.

The road surface is generally in a good condition, with the notable exception of the corners of the junction of the boreen that runs west past the Church. The provision and quality of footpaths varies considerable. Many sections of the street are







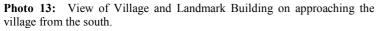


Photo 14: Billboards detract from view of historic building.

Photo 15: Attractive stone stile adjacent to bridge.









Photo 10 & 11: Intermittent provision of footpaths and exceptionally narrow footpath widths as shown above raise concerns for pedestrian safety. Redevelopment of the above site could see a 'rationalisation' in the building line linking into to the neighbouring site to the north.

Photo 12a: Though the road carriageway is fairly wide, vehicles tend to park on the footpath (west side of street).

Photo 12b: Poor footpath condition on the west side of the village's centre.

Photo 12c: Poor road surface at the junction to the Church.



without a footpath, though they do tend to exist immediately in front of where development has taken place.

All footpaths are constructed in concrete with no kerbing as such, the one exception being the section of tarmac footpath leading towards the school. Close by however, footpaths are so narrow as to be practically meaningless or they include steps, both of which hinder their use for wheelchair users and children's buggies.

Serious consideration should be given to traffic calming measures so as to force the movement of vehicles to proceed as a slower speed through the village. This would also facilitate the provision of footpaths with designated on-street car parking bays.

Design Principles based on distinctive local character.

The following principles will apply and should be read in conjunction with the Urban Design Map:

- Examine the feasibility of providing a designated village park along the stream course immediately west of the Church and graveyard.
- Promote the development of a linear park along the stream course on lands to be developed in the future.
- Encourage a consistent and uniform treatment to the stream course on existing developed lands.
- Improve the provision of footpaths leading from the village centre to the National School to include the possibility of removing or altering the building line to accommodate a safer environment for the pedestrian.
- Examine the feasibility of enhancing the streetscape in the centre of the village by narrowing the main carriageway, extending the footpath and incorporating designated car parking bays and street trees, defined by attractive kerbing and surface materials.
- Promote quality design treatments of all focal sites and buildings identified on the Urban Design Map.
- Improve the quality of bins in the village through painting, maintenance and/or replacement.
- Examine the feasibility of providing all overhead wires underground, so as to improve the quality of the streetscape.
- Maintain the traditional water pump as a historic feature of interest in the streetscape.
- Ensure that all new infill developments have regard to established building lines or tie in with the building lines of adjacent plots on either side.
- Ensure that any new infill development respects traditional building lines in the vicinity. New infill developments will be expected to have regard for the Design Guidelines on Infill Development (Appendix A).

See Appendix A for **Design Guidelines for Future Infill Development**







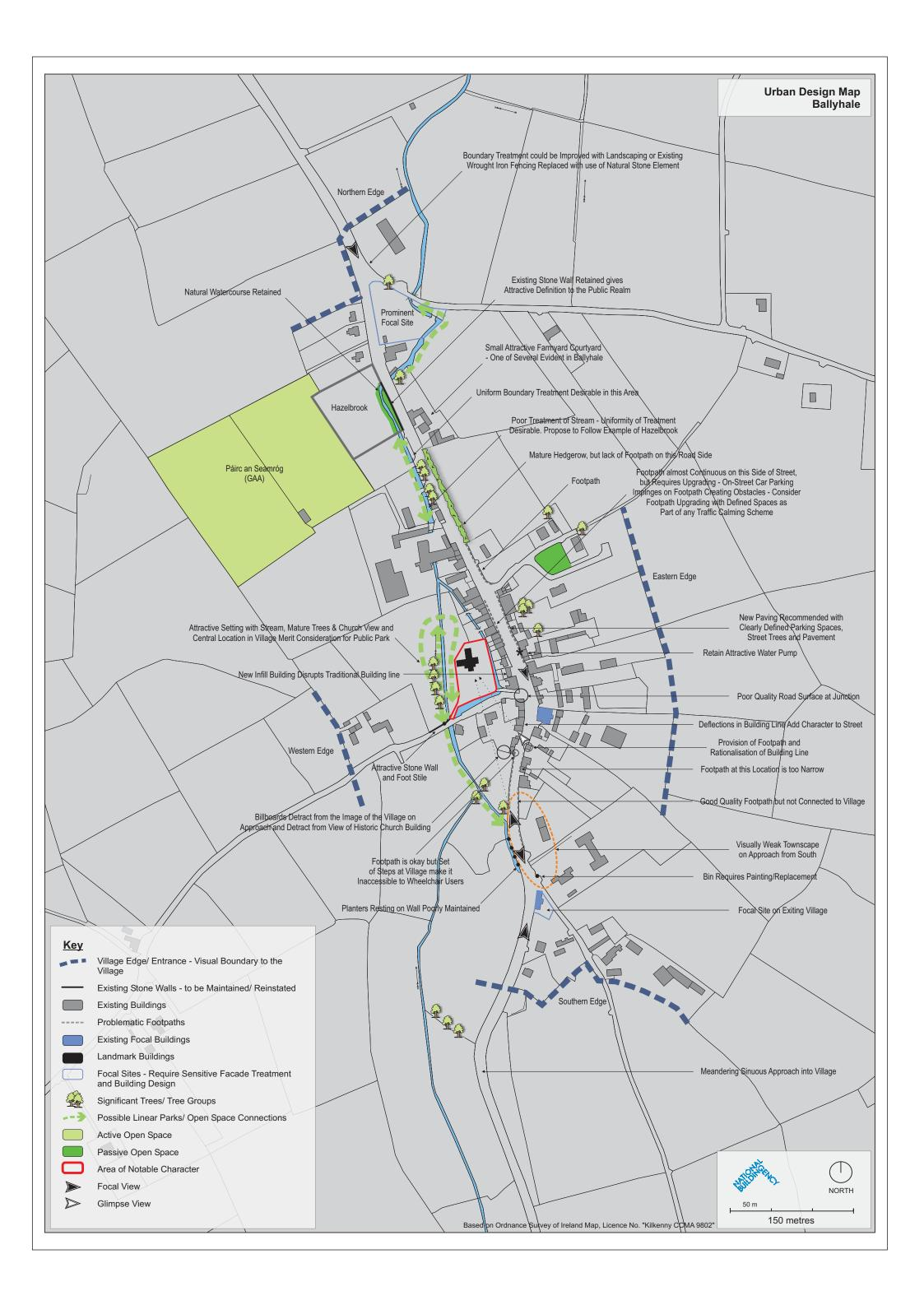


Photo 16: Example of poorly maintained bin in front of National School.

Photo 17: Traditional water pump - a historic feature of interest in the street.

Photo 18: The proliferation of overhead wires detracts from the streetscape.

Photo 19: Room for improvement - the broad street pattern facilitates surface improvements with parking bays, street trees, street furniture and possibly new paving in the form of stone sets.



Appendix A

Urban Design Guidelines on Future Development

1. Introduction

These guidelines are aimed at enhancing the traditional character of the village streetscape. They are aimed at giving landowners, developers and their architects a clear view as to how the design of a new infill development should be considered. It will also be used by the Planning Authority when judging subsequent planning applications.

The Planning Authority also acknowledges that many planning applications are not submitted by individuals with professional qualifications in architecture and/or design. These guidelines will therefore also assist applicants, including their designers, in drawing attention to some of the more important issues of design and layout.

2. The Importance of Good Design

Good design can enhance the attractiveness and quality of a place, making it a place that people like to visit, work and live in. It therefore has many benefits for the entire community.

When designing for a new infill building, consideration should always be given to the existing building fabric, for it is the existing pattern and appearance of these buildings, related to the unique history and morphology of a place, that makes one village or town different from the next. The building fabric therefore is a reflection of the character of a place and if we permit this character to be eroded, either though dereliction, decay and/or demolition and replacement with insensitive new build, then we erode the uniqueness of the place.

Therefore, where possible, consideration should always be given to building conservation. Where conservation is not possible, as in cases where there is already a gap in the streetscape, or where a conservation architect or other specialist in the area considers a building as structurally unsound or prohibitively expensive to merit conservation, then consideration will need to be given to designing a new building.

3. Basic Considerations in Designing New Infill Development

The insertion of a new building into an older area, requires a very careful and sensitive approach. However, good a new building is, there must be proper attention given to its effect on its surroundings, in particular, the manner in which it relates to its adjacent buildings in the streetscape. In this regard, it is important that the building is 'contextually compatible' - this requires an examination of the context in terms of historical plot width, building height, established building lines, fenestration pattern, roof profile, materials, local features or other distinctive elements.

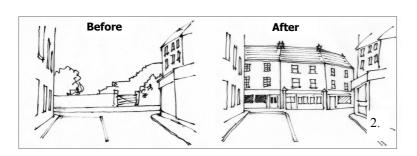
In order for a building to be contextually compatible, however, it does not mean that it has to follow each of these characteristics in a slavish manner, this would only result in pastiche - a mimic of the past. Rather the architect or designer should view these elements of context and select components in the design of the new infill development. For example, the new building might adhere to the established building height, building line and plot width, but might introduce some new materials or fenestration pattern, which nonetheless respect context (see Sketch 1).

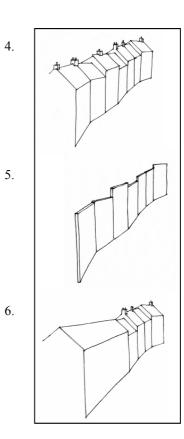


Respecting Plot Widths

Traditionally, plots in towns and villages are relatively long and narrow, reflecting Medieval burgage plots. This is reflected in the facades of buildings and their narrow widths along the street front (See Sketches 1, 2 & 3).

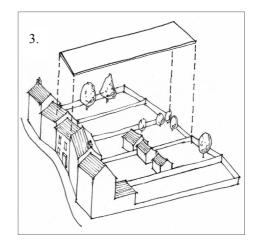
New infill development that extends over more than one historic plot, should address the plot through design, with variations in façade composition that echo the historical plot pattern (Sketch 2).






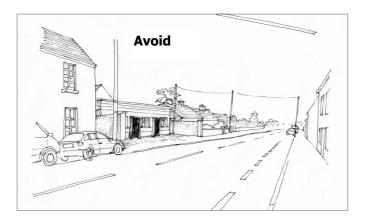
Building Lines and Building Heights Sketches 4 & 5 (Above): Note how the building lines meander and deflect. Note also how building heights tend to vary with a limited range. These are important principles of the Irish street-scape as reflected in Kilkenny's villages.

Plot Amalgamation - Sketch 6: While the scale of the building is generally consistent with what was there before, plot amalgamation, demolition and new build, have erased the traditional character and resulted in an unsatisfactory composition in the streetscape.











Building Lines and Building Heights

Sketch 8: In some sections of the street, the building line and building heights will be consistent and almost perfectly straight.

In such cases, new infill development will be expected to conform with the established building line.

Sketch 9: Typically, however, the building line will be almost continuous, but will also be continuously deflecting, with subtle twists and turns.

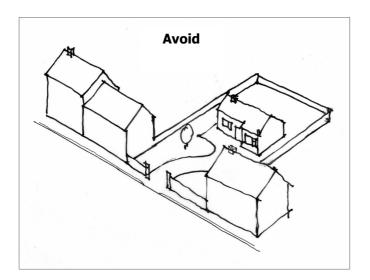
New infill development should respect this pattern and acknowledge it in its design. Where a new infill opportunity spans across two traditional plots (as a result of plot amalgamation), the new design should consider re-introducing a deflection.

Many examples exist in Kilkenny's towns and villages where an individual building façade introduces a deflection in its building line - typically on bends within the street.

Note also how building heights are not perfectly straight but continually step up and down within a limited range. This feature and the chimneys introduce a strong rhythm in the streetscape and should be acknowledged in new infill designs.

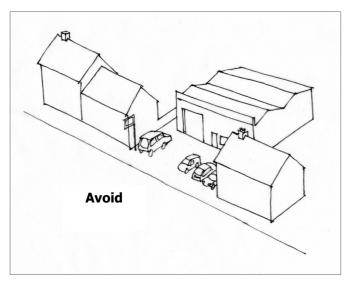
Sketch 10: New infill development should avoid disrupting established building lines, as in this example, as it reduces the sense of enclosure and composition of the streetscape.

Sketch 11: Traditionally a set-back in building lines was only reserved for important civic buildings, such as Churches, public libraries and other institutional buildings, and occasionally important town houses.

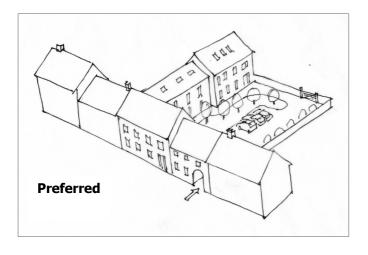


Building Lines and Building Set-Backs

Sketch 12 - Avoid this condition - suburban style development in the town or village centre with a disruption of traditional building line.




Sketch 13: Avoid this Condition - disruption of building line associated with large commercial development.



Sketch 14: Preferred option for infill development - building line reestablished and backlands opened up for more comprehensive development, such as residential townhouses, apartments and/or offices.







Building Height:

Sketch 15:

The number of storeys is not a good judge of building height. Note in this example, all of the buildings are two storeys high, yet considerable variation in height occurs.

Though the scale and mass of the larger building on the left may appear out of character, it maintains traditional building line and façade composition, namely the vertical emphasis of the window, and therefore sits comfortably in the street-scape.

Fenestration Patterns

Sketch 16:

In the above example (Sketch 15) windows maintain the traditional vertical emphasis.

In this example (Sketch 16), the ground floor windows have been inappropriately altered, with a more horizontal empahsis and the pattern and symmetry is lost. This condition should be avoided in the design of new infill development.

Sketch 17:

Note that while fenestration patterns are generally balanced and symmetrical this is not always the case, as in the example shown below.




Solid to Void Ratio.

Sketch 18:

The solid to void ratio refers to the relationship between the voids (i.e., the window and door openings) to the solid (i.e., proportion of a building façade that comprises a blank or solid wall). A balance should be achieved between the two.





The Treatment of Corners.

Sketches 19 & 20:

Corner sites generally tend to hold more prominent positions in the Irish street-scape and therefore they deserve slightly more elaborate treatments.

This can be achieved by simply stepping up the height on corner sites, or introducing simple design features such as splayed corners (emphasizing entrances - see Sketch 20), curved facades, or appropriately designed turrets.

A prerequisite for the design of any corner building is that they should be orientated to overlook both streets that they are positioned on, as this not only increases natural surveillance of the street, but also enhances the image of the building as viewed from the public realm - the street.

BIBLIOGRAPHY

Carrigan, Reverend William, 1905 *The History and Antiquities of the Diocese of Ossory*, Dublin: Sealy, Bryers and Walker

Department of the Environment and Local Government, 2002 *The National Spatial Strategy* 2002 – 2020, Stationery Office

Department of the Environment and Local Government, 2001, Childcare Facilities – Guidelines for Planning Authorities, Stationery Office

Department of the Environment and Local Government, 2000 Retail Planning Guidelines for Planning Authorities, Stationery Office

Department of the Environment and Local Government, 1999 Residential Density Guidelines for Planning Authorities, Stationery Office

Department of the Environment and Local Government, 1998 Recommendations for Site Development Works for Housing Areas

Department of Environment & Local Government, 1996 Conservation Guidelines

Department of Justice, Equality and Law Reform, 2002 We like this place – Guidelines for Best Practice in the Design of Childcare Facilities

Kilkenny County Council, 2002 County Development Plan

Kilkenny County Childcare Committee, 2002 Childcare Development Plan 2002 - 2006

Kilkenny County Development Board, 2002 County Kilkenny Rural Transport Audit – Rural Transport Audit Report and Needs Assessment